IUCN RED LIST

ECOSYSTEMS ASSESSMENTS

www.iucnrle.org

Mangroves of the Warm Temperate Northwest Atlantic



Daniel A. Friess¹, Ena L. Suárez², Anna R. Armitage³, Cheryl Doughty⁴, Laura C. Feher⁵, Ilka C. Feller⁶, Alejandro Fierro⁷, Kara R. Radabaugh⁸, Lorae T. Simpson⁹, William C. Vervaeke¹⁰ & Carlos Zamora-Tovar¹¹

¹ Department of Earth & Environmental Sciences, Tulane University, New Orleans, LA 70118, USA

² International Union for Conservation of Nature IUCN HQ, 1196 Gland, Switzerland

³ Department of Marine Biology, Texas A&M University at Galveston, Galveston, TX 77553, USA

⁴ Earth System Science Interdisciplinary Center, University of Maryland, College Park, MD 20740, USA

⁵ National Park Service, Northeast Coastal and Barrier Network, Fredericksburg, VA 22401, USA

⁶ Smithsonian Environmental Research Center, Smithsonian Institution, Edgewater, MD 21037, USA

⁷ School of Earth, Environmental, and Marine Sciences, University of Texas Rio Grande Valley, Brownsville, TX 78520, USA

⁸ Fish and Wildlife Research Institute, Florida Fish and Wildlife Conservation Commission, St. Petersburg, FL 33701, USA

⁹ St. Johns River Water Management District, Palatka, FL 32178, USA

¹⁰ National Park Service, Southeast Coast Inventory and Monitoring Network, Jacksonville, FL 32277, USA

¹¹ Instituto de Ecología Aplicada, Universidad Autónoma de Tamaulipas, Ciudad Victoria, Tamaulipas 87019, México

Abstract

The 'Mangroves of the Warm Temperate Northwest Atlantic' province is a regional ecosystem subgroup (level 4 unit of the IUCN Global Ecosystem Typology). It includes the marine ecoregions of Carolinian and Northern Gulf of Mexico. The biota is characterized by 3 species of mangroves: *Avicennia germinans, Laguncularia racemosa, and Rhizophora mangle,* and 1 mangrove associate *Conocarpus erectus,* though not all species are equally distributed throughout the province.

Mangroves in this province cross the USA and Mexico and are quite unique, as they exist at the latitudinal range limit of the mangrove ecosystem. The majority of mangroves in this province are located in Florida and Louisiana (USA), though substantial mangrove patches can be found in Texas (USA) and Tamaulipas (Mexico). Small mangrove patches are present in Mississippi and have recently been found in Georgia (USA) at a latitude of 30.74°N, making these some of the northernmost mangroves in the world. Mangroves in this province also experience a longitudinal aridity gradient, with more arid conditions experienced in the west (Tamaulipas, Mexico; Texas, USA) and wetter conditions in the east (Louisiana, Florida, USA).

Today, mangroves in the Warm Temperate Northwest Atlantic cover a minimum of 83.11 km², though due to challenges in measuring the extent of patchy mangroves at their latitudinal range limits, we expect the actual extent to be higher, and we consider the extent presented here to be a substantial underestimate. Based on global datasets, mangrove net area change in this province has been -11% since 1996, with mangrove loss caused by a combination of anthropogenic (land use change, pollution) and climatic (freezes, drought) drivers. If this trend continues, an overall change of -55% is projected over the next 50 years. Furthermore, under a high sea level rise scenario (IPCC RCP8.5) \approx 83% of mangroves in the Warm Temperate Northwest Atlantic would be at risk of submergence by 2060. Moreover, \approx 3% of the province's mangrove ecosystem is experiencing degradation, with the potential to increase to \approx 8% within a 50-year period, based on a vegetation index decay analysis. Overall, mangroves in the Warm Temperate Northwest Atlantic province are assessed as **Critically Endangered (CR)**. However, this conclusion should be interpreted with caution, due to challenges to mapping mangroves at this latitudinal range limit, as well as limitations to the sea-level rise modelling approaches used in this study. Important data gaps found in this study highlight a strong need for continued focused mangrove research in this province.

Citation:

Friess, D.A., Suárez, E.L., Armitage, A.R., Doughty, C., Feher, L.C., Feller, I.C., Fierro, A., Radabaugh, K.R., Simpson, L., Vervaeke, W.C. & Zamora-Tovar, C. (2024). '*IUCN Red List of Ecosystems, Mangroves of the Warm Temperate Northwest Atlantic'*. EcoEvoRxiv.

Corresponding authors:

Friess, D.A. (dfriess@tulane.edu) - Suárez E.L. (ena.suarez@iucn.org)

Keywords:

Mangroves; Red List of Ecosystems; threats; USA; Mexico; Tamaulipas; Texas; Louisiana; Florida

Ecosystem classification:

MFT1.2 Intertidal forests and shrublands

Assessment's distribution:

Warm Temperate Northwest Atlantic province

Summary of the assessment:

Criterion	Α	В	С	D	E	Overall	
Subcriterion 1	DD	LC	DD	DD	NE		
Subcriterion 2	EN	LC	CR	LC	NE	CR	
Subcriterion 3	DD	LC	DD	DD	NE		
CR: Critically Endangered, EN: Endangered, LC: Least							
Concern, DD: Data Deficient, NE: Not Evaluated							

Mangroves of The Warm Temperate Northwest Atlantic



1. Ecosystem Classification

IUCN Global Ecosystem Typology (version 2.1, Keith et al. 2022)

Transitional Marine-Freshwater-Terrestrial realm

MFT1 Brackish tidal biome

MFT1.2 Intertidal forests and shrublands

MFT1.2_4_MP_06 Mangroves of the Warm Temperate Northwest Atlantic

IUCN Habitats Classification Scheme (version 3.1, IUCN 2012)

1 Forest

1.7 Forest – Subtropical/tropical mangrove vegetation above high tide level *below water level*¹

- 12 Marine Intertidal
 - 12.7 Mangrove Submerged Roots

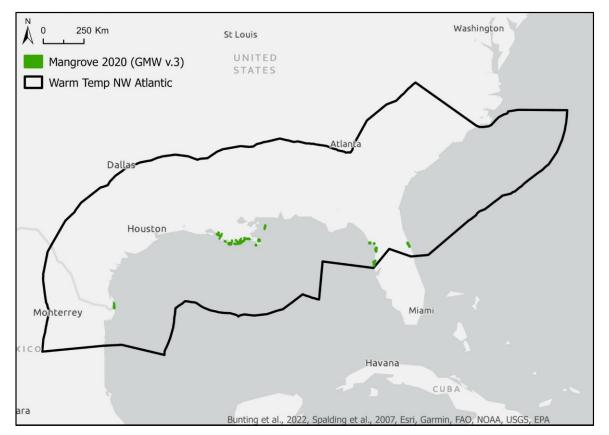


Figure 1. Mangroves of the Warm Temperate Northwest Atlantic for the year 2020. Mangrove extent data from Bunting *et al.* (2022); marine ecoregion province delimitation modified from Spalding *et al.* (2007). Note that this mangrove extent is based on global data and is considered by the authors to be a substantial underestimate.

¹Note on the original classification scheme. This habitat should include mangrove vegetation below water level. Mangroves have spread into warm temperate regions to a limited extent and may occasionally occur in supratidal areas. However, the vast majority of the world's mangroves are found in tropical/subtropical intertidal areas.

2. Ecosystem Description

Spatial distribution

The province 'Mangroves of the Warm Temperate Northwest Atlantic' is a regional ecosystem subgroup (level 4 unit of the IUCN Global Ecosystem Typology). It includes the marine ecoregions of the Carolinian and Northern Gulf of Mexico (Figure 1), which extends across Mexico (Tamaulipas) and the United States (primarily Texas, Louisiana, and Florida). Northernmost parts of this province are at one of the latitudinal range limits of global mangrove distribution, characterised by mangroves of relatively short stature and generally patchy distribution, particularly at their northernmost limit, where mangroves may exist as individual trees or small forest patches. Individual mangrove shrubs have been reported on barrier islands off the coast of Mississippi, USA (Scheffel *et al.*, 2013; Macy *et al.*, 2019), and self-sustaining mangrove patches of *Avicennia germinans* have recently been found in southern Georgia, USA at an estimated latitude of 30.74 °N (Vervaeke *et al.*, *in prep*). This is a similar latitude to mangroves in southern Japan (30.81°N; Ximenes *et al.*, 2023), making these some of the northernmost mangroves in the world.

Using global remote sensing datasets of mangrove coverage, the estimated extent of mangroves in this province was 83.1 km² in 2020, representing about 0.1% of the global mangrove area (Bunting *et al.*, 2022). However, an important caveat is that both Bunting *et al.* (2022) and other studies that have mapped mangroves in this province (e.g., Giri *et al.*, 2023), do not comprehensively map all mangroves in the Warm Temperate North Atlantic. In particular, important mangrove areas are present in Tamaulipas (Mexico), Texas, and northern Florida (USA) (e.g., Valderrama *et al.*, 2014; Armitage *et al.*, 2015; Snyder *et al.*, 2022; Bardou *et al.*, 2023) that are not currently mapped using these global data products. Mangroves in Tamaulipas, including in this province are estimated to cover 36.6 km² (Zamora-Tovar *et al.*, 2024) and form a discontinuous ecosystem along the coast (Zamora-Tovar, 2018).

Mapping at ecosystem range limits is challenging because land cover maps generally classify the dominant land cover. So, low-density, short-stature mangrove vegetation growing in a tidal marsh will likely be misclassified as tidal marsh in remote sensing analyses. Additionally, land cover maps often use a minimum mapping unit to limit the minimum parcel size. In Florida water management district land cover maps, for instance, the minimum mapping unit is 0.2 ha (e.g., SJRWMD, 2018). Thus, a wetland that includes a narrow mangrove fringe (less than 0.2 ha in size) along a tidal marsh would be classified accordingly. In northern Florida, for example, mangrove extents mapped at moderate resolutions missed 84% of the mangroves detected with higher-resolution imagery (Doughty *et al., accepted*). Finally, land cover maps often take several years to produce. Thus, land cover needs to be captured in real time, and expanding mangrove coverage is underestimated. For these three reasons (patchy distribution, small parcel size, and rapid change) mangrove expansion at higher latitudes is often underestimated in traditional land cover mapping. Considering these caveats, we estimate the actual extent of mangroves in this province to be substantially higher than that proposed by Bunting *et al.* (2022), similar to the conclusion of a prior study (Bardou *et al.*, 2023; Figure 2).

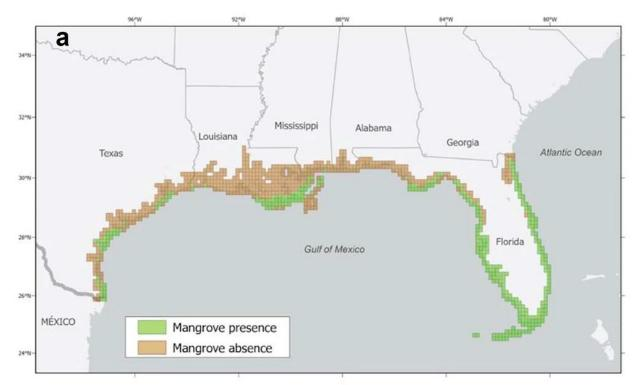


Figure 2. Expected mangrove distribution in the Warm Temperate Northwest Atlantic, estimated by expert judgement. Note that this covers mangroves in Texas, Louisiana, Mississippi, northwest Florida, and northeast Florida (USA) only and excludes recent mangroves found in Georgia (USA) as well as mangroves in Tamaulipas (Mexico). This map also includes mangroves in South Florida, which is outside the Warm Temperate Northwest Atlantic Province. Reproduced from Bardou *et al.* (2023).

Mangrove area change

Using global remote sensing datasets (with the abovementioned caveats), there has been a -11.2% net area change since 1996 (data from Bunting *et al.*, 2022). Other data sources support the observation of a net loss of mangrove forests in this province. Giri *et al.* (2023) mapped mangrove forest cover change for the conterminous United States between 1980 and 2020 (Figure 3). Note that this includes areas outside of the Warm Temperate Northwest Atlantic province; data from this study were not publicly available, so could not be analysed for this province only. This study shows that mangroves in Texas experienced a net gain in mangrove area (<10% increase) over this time period, while Louisiana experienced a net reduction in mangrove area (10–20%). Florida showed mixed mangrove area dynamics; the west coast of north Florida experienced a net loss (<10%) of mangrove area. However, other studies suggest a small increase in mangrove area between 1990 and 2014 (Dix *et al.*, 2021).

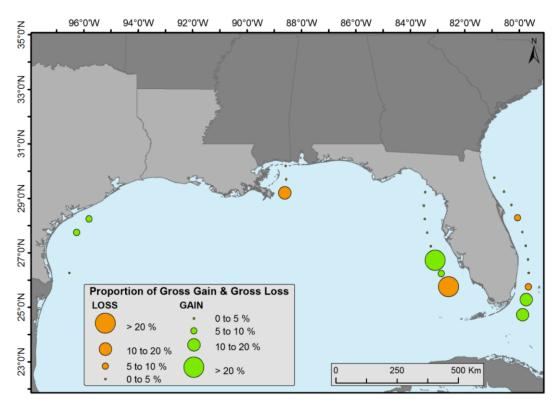


Figure 3. Proportion of mangrove forest cover change in the conterminous United States between 1980 and 2020, summed by 0.5° latitudinal intervals. Note that this covers mangroves in the United States only, and also includes mangroves in South Florida, which is outside the Warm Temperate Northwest Atlantic province. Reproduced from Giri *et al.* (2023).

Mangroves in Tamaulipas, Mexico are unlikely to contribute substantially to the overall losses observed in this province. Evidence suggests that mangroves here have increased in area by 16% from 1970 to 2005 (Valderrama *et al.*, 2014). Data from 2005 to 2020, available from the federal agency Comisión Nacional para el Conocimiento y Uso de la Biodiversidad (CONABIO), show mangroves being mapped in Laguna Madre and the Rio Bravo Delta for the first time. However, increases between 2015 and 2020 may be due to changing definitions of mangrove land cover classes in the most recent assessment (Acosta-Veláquez *et al.*, 2023).

While mangroves show a general trend in reduction in areal extent globally (e.g., Bunting *et al.*, 2022) and in this province specifically (Giri *et al.*, 2023; *this study*), it should also be noted that mangroves are expanding into tidal marsh-dominated areas in many parts of the province. This has been observed particularly in Louisiana and the Atlantic coast of Florida (USA) and is linked in part to the decreasing frequency of extreme cold events (Cavanaugh *et al.*, 2014; Osland *et al.*, 2020a), though other biophysical limitations are also expected to control range expansion along these coastlines (Bardou *et al.*, 2020). However, such gains are likely to be missed by current mangrove mapping efforts using coarser resolution imagery (see above).

Biotic components of the ecosystem (characteristic native biota)

The mangroves of the Warm Temperate Northwest Atlantic province contain 3 recorded true mangrove plant species (IUCN, 2022; Appendix 1), 1 mangrove associate, and multiple associated plant species. The distribution of the 3 main mangrove plant species is indicated by Osland *et al.* (2018); *Avicennia germinans*

is the most widespread species, found across the entire province, and *Rhizophora mangle* is present in Tamaulipas (Mexico), and the Gulf and Atlantic coasts of north Florida (USA). Some *R. Mangle* individuals can also be found in Texas (USA). *Laguncularia racemosa* is indicated to be present in southern Tamaulipas (Mexico) and the Gulf and Atlantic coasts of north Florida (USA). Tamaulipas shows a changing distribution of species; it contains all species of mangroves in the south, though only *A. germinans* is present in the northern half of the state close to the Mexico/USA border (Zamora-Tovar, 2018), with tree height and stem diameter decreasing further north (Zamora-Tovar & Fierro, *accepted*).

Conocarpus erectus is sometimes considered a true mangrove, though can be considered a mangrove associate (as it is in Florida) because it lacks many morphological features that characterise mangroves, and can be found inland (Tomlinson, 1986). The IUCN Red List of Species considers *C. erectus* a mangrove associate. This species can be found as far north as Levy and Volusia Counties in Florida (USA). The fern *Acrostichum danaeifolium* is also found in some parts of north and central Florida (USA).

While likely an underestimate, there are at least 100 animal species within the taxa Actinopterygii (34), Anthozoa (4), Aves (48), Chondrichthyes (2), Gastropoda (3), Insecta (1), Mammalia (6) and Reptilia (2) associated with mangrove habitats in the IUCN Red List of Threatened Species (IUCN, 2022). 90% have a Red List status of Least Concern, including the Bald eagle *Haliaeetus leucocephalus*, Mangrove cuckoo *Coccyzus minor*, Ocelot *Leopardus pardalis*, Collared peccary *Pecari tajacu*, and various mojarra species. Three species are considered Near Threatened (Bonefish *Albula vulpes*, Reddish egret *Egretta rufescens*, Jaguar *Panthera onca*), four species are considered Vulnerable (Atlantic goliath grouper *Epinephelus itajara*, Yellowmouth grouper *Mycteroperca interstitialis*, Lemon shark *Negaprion brevirostris*, Diamondback Terrapin *Malaclemys terrapin*), one species is considered Endangered (Yellow-headed amazon *Amazona oratrix*) and one species is considered Critically Endangered (Smalltooth sawfish *Pristis pectinata*). The status of Scamp *Mycteroperca phenax* is listed as Data Deficient. See Appendix 2 for the full list of associated species.

Abiotic Components of the Ecosystem

Mangrove soils are generally nutrient-limited (particularly for nitrogen and phosphorus). Mangrove distribution is influenced by myriad interactions between landscape position, climate, hydrology, relative sea level, geomorphic processes, and natural disturbances such as storms and pests. Precipitation and allochthonous sediment input promote mangrove establishment once physiological thresholds related to tidal inundation and hydrodynamic forcing are overcome (Balke *et al.*, 2011; Friess *et al.*, 2012), and long-term persistence is determined in part by the balance between positive (sediment accretion, organic matter production, wrack accumulation, etc.) and negative (organic matter oxidation, sediment compaction, etc.) surface elevation change processes (Krauss *et al.*, 2014). High rainfall reduces salinity stress and increases nutrient loading from adjacent catchments, while tidal flushing also regulates salinity and nutrient cycling.

The geomorphic setting is a key control of mangrove structure (Rovai et al., 2021) and ecosystem carbon

storage (e.g., Rovai *et al.*, 2018). As per Worthington *et al.* (2020), most mangroves in this province are classified as deltaic, so will be primarily minerogenic systems that receive allochthonous sediment input. This is particularly the case for mangroves in Louisiana (USA). Mangroves in northeast Florida (USA) are considered lagoonal, and some mangrove areas in northwest Florida are considered fringing systems. Since this model is based on data from Global Mangrove Watch, it misses substantial mangrove areas in northern Florida and Texas (USA), and Tamaulipas (Mexico). However, observations suggest that many of these systems would be classified as fringing or lagoonal.

Mangroves at the poleward limit in the Warm Temperate Northwest Atlantic are highly sensitive to freezing and chilling, so mangrove ecosystem structure and function are strongly influenced by the duration and frequency of winter air temperature extremes (e.g., Osland *et al.*, 2020b; Martinez *et al.*, 2024; see also Section 3 below). Mangroves in this province also exist along an aridity gradient that varies from west (Tamaulipas, Texas; semi-arid) to east (Louisiana, Florida; humid), which may influence vegetation growth rates and morphology. Hypersaline conditions probably limit Mangrove distribution in Tamaulipas, Mexico (Osland *et al.*, 2018). Cyclones have had observable impacts on vegetation structure and distribution that can result in physical damage, sediment and nutrient deposition, erosion, or compaction of the substrate on an occasional but large-scale basis (e.g., Armitage *et al.*, 2020; Krauss & Osland, 2020; Kennedy *et al.* 2020).

Key processes and interactions

Mangroves, in areas where they are dominant, are foundational species. Mangrove vegetation species have evolved a number of species-specific traits and adaptations to survive in a physiologically stressful coastal environment. These include pneumatophores, salt excretion glands, viviparous reproduction, and propagule buoyancy (Tomlinson, 1986) that promote establishment and persistence in poorly aerated, saline, mobile, and tidally inundated substrates. Mangroves also serve as important blue carbon sinks, incorporating organic matter into sediments and living biomass above and below ground; mangroves produce large amounts of detrital material which is either buried in waterlogged sediments, consumed and cycled by crabs and gastropods, or more commonly decomposed by fungi and bacteria (Adame *et al.*, 2024).

3. Ecosystem Threats and vulnerabilities

Main threatening process and pathways to degradation

Mangrove deforestation and degradation in the Warm Temperate Northwest Atlantic are driven by a number of anthropogenic and natural processes.

Anthropogenic threats to mangroves

Large-scale direct land cover changes occurring in the Warm Temperate Northwest Atlantic include urban and port development (*IUCN Threat Classification 1.1-1.3*, see Section 4 below) and the creation of mosquito impoundments (*6.3*; *sensu* Middleton *et al.*, 2008; Giri *et al.*, 2023).

Pollution is a key threat to mangroves in this province, particularly oil spills in Louisiana and Texas, USA (9.2.1; Duke, 2016), often due to pipeline ruptures or ship collisions. For example, large areas of mangroves were affected by the Deepwater Horizon oil spill in the Gulf of Mexico (Mendelssohn *et al.*, 2012). Mangrove vegetation is sensitive to oil and oil dispersants and is affected due to chemical toxicity and the smothering of pneumatophores (Duke, 2016). In other locations, pollution sources include septic tank leaks (9.1) and agricultural runoff (9.3). Microplastics also commonly accumulate in mangrove soils (Maghsodian *et al.*, 2022), and this has been observed in this province (e.g., Shruti *et al.*, 2021; Culligan *et al.*, 2022), though the long-term impacts on mangroves are uncertain.

At smaller scales, mangroves in this province are affected by debris from falling space rockets and their collection near Boca Chicas (Texas, USA) and Cape Canaveral (Florida, USA; *6.2-6.3*); controlled vegetation burns in some locations such as Cape Canaveral (Florida, USA; *7.1.1*); and grazing by non-native species such as Nilgai antelope (Texas, USA) and feral pigs (Louisiana and Florida, USA; *8.1.2*).

Climatic controls on mangroves

With climate change, mangroves in the Warm Temperate Northwest Atlantic are expected to experience increases in air temperature, increases in cyclone frequency and intensity, a potential decrease in precipitation, and increases in sea level (Friess *et al.*, 2022). The major climatic driver controlling mangrove distribution at their global range limit is temperature, specifically the frequency, duration and magnitude of freeze events (*11.3*). Mangroves in this province are sensitive to extreme low temperatures, and it has been suggested that mangrove distribution in northeast Florida is controlled by a threshold of extreme low temperatures of -4 °C (Cavanaugh *et al.*, 2014). Mangroves are impacted by extremely low-temperature events due to disruptions in vascular water transport (Stuart *et al.*, 2006), though their overall sensitivity is affected by phenotype and local microclimatic conditions. While a reduction in freeze events due to climate change is generally expected to lead to an increase in mangrove area and a latitudinal increase in their range limit (e.g., Cavanaugh *et al.*, 2015), freeze events will cause localised mangrove loss so that future expansion is likely to occur in a stepwise fashion (Giri *et al.*, 2023).



Mangrove defoliation due to a freeze event in Texas, USA in 2021 (photo credit: A. Armitage).

Mangroves in this province have been observed to reduce the erosional impacts of cyclones (Pennings *et al.*, 2021), though cyclones themselves have had observable impacts on mangrove forest structure (*11.4;* Armitage *et al.*, 2020), including impacts on above- and below-ground biomass (e.g., Krauss & Osland, 2020; Kuhn *et al.*, 2021). This threat is projected to increase in the future due to climate change, particularly in this province (Mo *et al.*, 2023). While some mangrove species such as *Avicennia germinans* are relatively resilient to cyclone impacts due to epicormic resprouting (as observed in this province, e.g., Armitage *et al.*, 2020), this is determined in part by the return period of cyclone activity, which is projected to decrease substantially with climate change in the Gulf of Mexico (Xi *et al.*, 2023).



Taller mangroves damaged by a hurricane event in Texas. Shorter-stature mangroves were protected from wind damage as the associated storm surge submerged them (photo credit: A. Armitage).

Drought (11.2) and concomitant increases in soil salinization have been observed to affect mangroves in western, more arid parts of this province, or slightly south of the province, such as the hypersaline Laguna Madre and Laguna de San Andres in Tamaulipas (Mexico). Mangroves in this area are already experiencing water stress due to hypersaline soil and estuarine water conditions, so are expected to be the most sensitive to changing precipitation regimes now and into the future compared to other mangrove areas in this province (Osland *et al.*, 2018). However, drought impacts on vegetation may also occur in wetter parts of the province; large areas of marsh dieback have been observed in Louisiana (USA) due to localised drought and saltwater intrusion (Elsey-Quirk *et al.*, 2024), though the impact on associated mangrove communities is currently unknown.



Mangrove defoliation in Laguna de San Andres, Tamaulipas, Mexico, located on the same coastline south of the Warm Temperate Northwest Atlantic province. Defoliation is attributed to physiological stress caused by hypersaline conditions that occurred during a drought in 2023 (photo credit: L. Priego).

While it is currently challenging to attribute changes in mangrove extent to sea-level rise (classified in the IUCN Threat Classification as *11.5 Other Impacts*), it is expected to affect mangrove distribution now and into the future, especially in combination with natural and anthropogenically-induced subsidence in locations such as Louisiana (USA), which will increase the relative sea-level rise that mangroves experience. Coastal wetlands have the ability to modify their sediment surface elevations relative to the tidal frame through a range of internal and external processes (Krauss *et al.*, 2014), though mangrove-specific responses to sea-level rise in this province are complex. Some field observations suggest that mangroves in some locations in this province may have greater elevation capital than surrounding tidal marshes (McKee & Vervaeke, 2018). Modelling suggests that mangroves may be better able to keep pace with sea-level rise compared to tidal marshes due to autochthonous belowground biomass production, but that this may increase vulnerability to sea-level rise once the system collapses and this organic material decomposes (Morris *et al.*, 2023).

Elevation deficits (where wetlands cannot keep pace vertically with rates of late-Holocene sea-level rise) are variable across the province, with wetlands in Texas and west Louisiana (USA) experiencing positive elevation deficits and those on the Mississippi Delta and northwest Florida (USA) experiencing a negative elevation deficit (Saintilan *et al.*, 2022). Furthermore, a recent study of surface elevation dynamics across 253 monitoring locations in Louisiana (USA) showed that 87% of coastal wetland sites are not keeping pace with contemporary rates of sea-level rise (Li *et al.*, 2024). As such, large areas of coastal wetlands in this

province are expected to be at risk from projected sea-level rise (e.g., White *et al.*, 2019; Reed *et al.*, 2020). Mangrove populations may show increased resilience in locations where they are able to migrate laterally upslope as sea levels rise, with this potential particularly high in Louisiana and parts of Florida (USA; Osland *et al.*, 2022), though shoreline transgression is currently outpacing rates of landward wetland migration in many locations in the United States, including parts of this province (Parkinson, 2024).

Definition of the collapsed state of the ecosystem

Mangrove forests exhibit remarkable dynamism, with vegetation species distributions adapting to local shifts in sediment distribution, tidal patterns, and variations in local inundation and salinity gradients. Disruptive processes can trigger shifts in this dynamism, potentially leading to ecosystem collapse. The Red List of Ecosystems recognizes collapse when the tree cover of diagnostic true mangrove species dwindles to zero, indicating complete loss (100%). Ecosystem collapse may manifest through the following mechanisms: a) restricted recruitment and survival of diagnostic true mangroves due to adverse climatic conditions (e.g., low temperatures); b) alterations in rainfall, river inputs, waves, and tidal currents that destabilize and erode substrates, hindering recruitment and growth; c) shifts in rainfall patterns and tidal flushing altering salinity stress and nutrient loadings, impacting overall survival.

Threat Classification

IUCN Threat Classification (version 3.3, IUCN-CMP) relevant to mangroves of the Warm Temperate Northwest Atlantic province:

1. Residential & commercial development

- 1.1 Housing & urban areas
- 1.2 Commercial & industrial areas
- 1.3 Tourism & recreation areas

3. Energy production & mining

- 3.1 Oil & gas drilling
- 3.2 Mining & quarrying
- 3.3 Renewable energy

4. Transportation & service corridors

- 4.1 Roads & railroads
- 4.2 Utility & service lines
- 4.3 Shipping lanes

6. Human intrusions & disturbance

- 6.1 Recreational activities
- 6.2 War, civil unrest & military exercises
- 6.3 Work & other activities

7. Natural system modifications

- 7.1 Fire & fire suppression
 - 7.1.1 Increase in fire frequency/intensity
- 7.2 Dams & water management/use
 - 7.2.1 Abstraction of surface water (domestic use)
 - 7.2.2 Abstraction of surface water (commercial use)
 - 7.2.3 Abstraction of surface water (agricultural use)

- 7.2.4 Abstraction of surface water (unknown use)
- 7.2.5 Abstraction of ground water (domestic use)
- 7.2.6 Abstraction of ground water (commercial use)
- 7.2.7 Abstraction of ground water (agricultural use)
- 7.2.8 Abstraction of ground water (unknown use)
- 7.2.9 Small dams
- 7.2.10 Large dams
- 7.2.11 Dams (size unknown)
- 7.3 Other ecosystem modifications

8. Invasive & other problematic species, genes & diseases

- 8.1 Invasive non-native/alien species/diseases
 - 8.1.2 Named species

9. Pollution

- 9.1 Domestic & urban waste water
 - 9.1.1 Sewage
 - 9.1.2 Run-off
 - 9.1.3 Type Unknown/Unrecorded
- 9.2 Industrial & military effluents
 - 9.2.1 Oil spills
 - 9.2.3 Type Unknown/Unrecorded
- 9.3 Agricultural & forestry effluents
 - 9.3.1 Nutrient loads
 - 9.3.3 Herbicides & pesticides
 - 9.3.4 Type Unknown/Unrecorded
- 9.4 Garbage & solid waste

11. Climate change & severe weather

- 11.2 Droughts
- 11.3 Temperature extremes
- 11.4 Storms & flooding
- 11.5 Other impacts

12. Other options

• 12.1 Other threat

4. Ecosystem Assessment

Criterion A: Reduction in Geographic Distribution

Subcriterion A1 measures the trend in ecosystem extent during the last 50-year time window. Unfortunately, there are currently no country-level estimates, nor common regional dataset that provides information for the entire target area in 1970. Therefore, mangroves in the Warm Temperate Northwest Atlantic are classified as **Data Deficient (DD)** for this subcriterion.

Subcriterion A2 measures the change in mangrove extent in any 50-year period, including from the present to the future: To estimate mangrove area in the Warm Temperate Northwest Atlantic mangrove area from 1996 to 2020, we used the most recent version of the Global Mangrove Watch (GMW v3.0) spatial dataset. The mangrove area in the province (and in the corresponding countries) was corrected for both omission and commission errors, utilizing the equations in Bunting *et al.* (2022). Mangroves in the Warm Temperate Northwest Atlantic province show a net area change of -11.2% (1996-2020) (Bunting *et al.*, 2022). This

value reflects the offset between areas gained (+0.6 %/year) and lost (-1.1 %/year). The largest decrease in mangrove area in this time series occurred between 2007 and 2015. Applying a linear regression to the area estimations between 1996 and 2020 we obtained a rate of change of -0.5 %/year (Figure 4). Assuming this trend continues in the future, it is predicted that the extent of mangroves in the Warm Temperate Northwest Atlantic province will change by -38.3% from 1996 to 2046; by -60.1% from 1996 to 2070; but by -55.1% from 2020 to 2070. Given that these predicted changes in mangrove extent are above 50% but below the 80% risk threshold, mangroves in the Warm Temperate Northwest Atlantic are assessed as **Endangered** (**EN**) under subcriterion A2. However, we note that setting habitat loss baselines is challenging (e.g., Teo *et al.*, 2023). Similarly, linear projections assume similar drivers and linear magnitudes of loss into the future, though drivers and rates of loss may be temporally and spatially variable (e.g., DeFries *et al.*, 2007; Sloan & Pelletier, 2012).

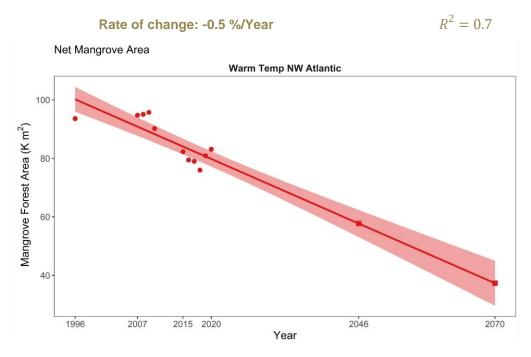


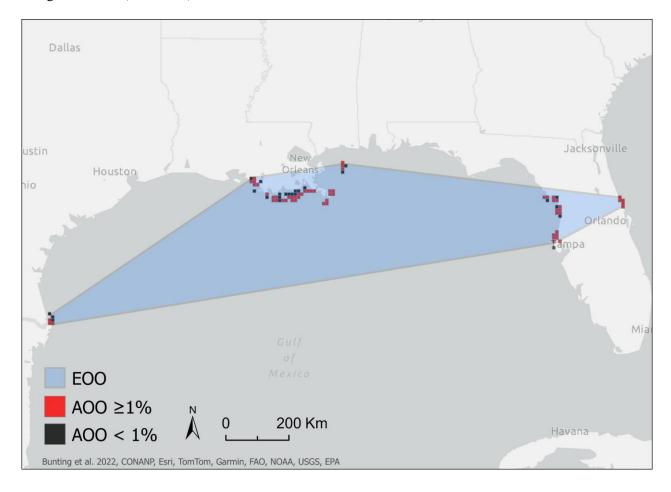
Figure 4. The Warm Temperate Northwest Atlantic province mangrove extent decline projected to 2070. Circles represent the province mangrove area between 1996 and 2020 based on the GMW v3.0 dataset and equations in Bunting *et al.* (2022). The solid line and shaded area are the linear regression and 95% confidence intervals. Squares show the Warm Temperate Northwest Atlantic province predicted mangrove area for 2046 and 2070. It is important to note that an exponential model (proportional rate of decline) did not give a better fit to the data ($\mathbb{R}^2 = 0.6$).

Subcriterion A3 measures changes in mangrove area since 1750. Unfortunately, there are no reliable data on the mangrove extent for the entire province during this period, and therefore mangroves in the Warm Temperate Northwest Atlantic are classified as **Data Deficient (DD)** for this subcriterion.

Overall, the ecosystem is assessed as Endangered (EN) under criterion A.

Criterion B: Restricted Geographic Distribution

Criterion B measures the risk of ecosystem collapse associated with restricted geographical distribution based on standard metrics (Extent of Occurrence EOO, Area of Occupancy AOO, and Threat-defined



locations). These parameters were calculated based on the 2020 Warm Temp NW Atlantic province mangrove extent (GMW v.3).

Figure 5. The Warm Temperate Northwest Atlantic Mangroves Extent Of Occurrence (EOO) and Area Of Occupancy (AOO) in 2020. Estimates based on 2020 GMW v3.0 spatial layer (Bunting *et al.*, 2022). The red 10 x 10 km grids (n = 59) cover 99% of the ecosystem's accumulated area, and the black grids 0 - 1% (n = 24). Note that this mangrove analysis is based on global data and is considered by the authors to be a substantial underestimate (see discussion above).

For 2020, the AOO and EOO were measured as 83 grid cells ($10 \times 10 \text{ km}$) and 331284.0 km^2 , respectively (Figure 5). Excluding from the AOO, those grid cells that collectively contain small patches covering less than 1% of the total mapped area of the ecosystem, the AOO was estimated as 59 ($10 \times 10 \text{ km}$) grid cells (Figure 5, red grids). As both the Extent of Occurrence (EOO) and the Area of Occupancy (AOO) exceed threat thresholds for sub-criteria B1 and B2, the ecosystem is considered **Least Concern (LC)** under these criteria.

Province	Extent of Occurrence EOO (Km ²)	Area of Occupancy (AOO)	Criterion B
The Warm Temperate Northwest Atlantic	331,284.0	59	LC

Given the absence of identifiable threats capable of precipitating the collapse of the entire ecosystem within a short time period, it is not plausible to determine the number of "threat-defined locations." Consequently, the ecosystem is evaluated as **Least Concern (LC)** under subcriterion B3.

Overall, the ecosystem is assessed as Least Concern (LC) under criterion B.

Criterion C: Environmental Degradation

Criterion C measures the environmental degradation of abiotic variables necessary to support the ecosystem. Subcriterion C1 measures environmental degradation over the past 50 years: There are no reliable data to evaluate this subcriterion for the entire province, and therefore mangroves in the Warm Temperate Northwest Atlantic are classified as **Data Deficient (DD)** for subcriterion C1.

Subcriterion C2 measures environmental degradation in the future, or over any 50-year period, including from the present. In this context, the impact of future sea level rise (SLR) on the mangrove ecosystem was assessed by adopting the methodology presented by Schuerch *et al.* (2018). This published model calculates both absolute and relative change in the extent of wetland ecosystems under various regional SLR scenarios (medium: RCP 4.5, and high: RCP 8.5), with consideration of sediment accretion. The Schuerch *et al.* (2018) model was applied to mangroves within the Warm Temperate Northwest Atlantic province boundary, with spatial extent based on Giri *et al.* (2011) (considered underestimated), and assuming mangrove landward migration was not possible.

Under an extreme sea-level rise scenario of a 1.1 meter rise by 2100, this model projects a submerged area of \approx 83% between 2010 and 2060, which is slightly above the 80% risk threshold. Therefore, considering that no mangrove recruitment can occur in a submerged system (100% relative severity), and that $\approx 83\%$ of the ecosystem extent will be affected by SLR, mangroves in the Warm Temperate Northwest Atlantic are currently assessed as Critically Endangered (CR) for subcriterion C2. This broadly matches similar conclusions by other studies e.g., Buchanan et al. (2022), where substantial wetland area in the Gulf of Mexico is expected to be lost even under high rates of sediment supply, particularly in Louisiana and parts of Texas. The Mississippi Delta in Louisiana is particularly at risk from projected inundation; a recent study suggests that 87% of coastal wetland monitoring sites are currently not keeping pace with sea-level rise and that 75% of Louisiana's coastal wetlands are expected to be drowned by 2070 (Li et al., 2024). Mangroves in this region may also be able to adapt through landward migration to higher elevation, however the evidence on the potential for landward migration of mangroves in this province is mixed; substantial landward migration space is available along many parts of the province, particularly in Louisiana and parts of Texas (Borchert et al., 2018), though observations in the mid-Atlantic and southeast USA (including one site in this province) suggest that shoreline transgression currently outpaces rates at which wetlands can migrate landwards (Parkinson, 2024).

Subcriterion C3 measures change in abiotic variables since 1750. There is a lack of reliable historic data on environmental degradation covering the entire province, and therefore the Warm Temperate Northwest Atlantic province is classified as **Data Deficient (DD)** for this subcriterion.

Overall, the ecosystem is assessed as Critically Endangered (CR) under criterion C.

Criterion D: Disruption of biotic processes or interactions

A global mangrove degradation model developed by Worthington & Spalding (2018) was used to assess the level of biotic degradation in mangroves of the Warm Temperate Northwest Atlantic province. This model is based on degradation metrics calculated from various vegetation indices (NDVI, EVI, SAVI, NDMI) using a Landsat time series (\approx 2000 and 2017). These indices represent vegetation greenness and moisture condition.

Mangrove degradation was calculated at a pixel scale (30 m resolution), on areas intersecting with the 2017 mangrove extent map (GMW v2). Mangrove pixels were classified as degraded if two conditions were met: 1) at least 10 out of 12 degradation indices showed a decrease of more than 40% compared to the previous period; and 2) all twelve indices did not recover to within 20% of their pre-2000 value (detailed methods and data are available at: maps.oceanwealth.org/mangrove-restoration/). The decay in vegetation indices has been used to identify mangrove degradation and abrupt changes, including mangrove die-back events, clear-cutting, fire damage, and logging; as well as to track mangrove regeneration (e.g., Murray *et al.*, 2020; Lee *et al.*, 2021). However, it is important to consider that changes observed in the vegetation indices can also be influenced by data artifacts (Akbar *et al.*, 2020). Therefore, a relative severity level of more than 50%, but less than 80%, was assumed.

Results from this analysis show that over a period of 17 years (≈ 2000 to 2017), $\approx 3\%$ of the Warm Temperate Northwest Atlantic mangrove area was classified as degraded, resulting in an average annual rate of degradation of $\approx 0.2\%$. Assuming this trend remains constant, $\approx +8\%$ of the Warm Temperate Northwest Atlantic mangrove area will be classified as degraded over a 50-year period. Since less than 30% of the ecosystem will meet the category thresholds for criterion D, the Warm Temperate Northwest Atlantic mangrove province is assessed as **Least Concern** (**LC**) under subcriterion D2b. However, the results obtained with this method should be interpreted with caution as mangrove areas are underestimated, due to challenges to mapping mangroves at this latitudinal range limit.

No data were found to assess the disruption of biotic processes and degradation over the past 50 years (subcriterion D1) or since 1750 (subcriterion D3). Thus, both subcriteria are classified as **Data Deficient** (**DD**).

Overall, the Warm Temperate Northwest Atlantic ecosystem remains Least Concern (LC) under criterion D.

Criterion E: Quantitative Risk

No model was used to quantitatively assess the risk of ecosystem collapse for this ecosystem; hence criterion E was **Not Evaluated (NE)**.

		A3	
Past 50 years	Future or any 50 years period	Historical (1750)	
DD	EN	DD	
B1	B2	B3	
Extent of Occurrence	ent of Occurrence Area of Occupancy		
LC	LC	LC	
C1	C2	С3	
Past 50 years (1970)	Future or any 50 years period	Historical (1750)	
DD	CR	DD	
D1	D2	D3	
Past 50 years (1970)	Future or any 50 years period	Historical (1750)	
DD	LC	DD	
	NE		
	CR		
	B1 Extent of Occurrence LC Past 50 years (1970) DD Past 50 years (1970)	Past 50 yearsFuture or any 50 years periodDDENB1B2Extent of OccurrenceArea of OccupancyICICPast 50 years (1970)C2 Future or any 50 years period CRD1D2 Future or any 50 years period CRD1D1 Future or any 50 years period Future or any 50 years period CRD1D2 Future or any 50 years period Future or any 50 years period 	

5. Summary of the Assessment

CR = Critically Endangered; EN = Endangered; LC = Least Concern; DD = Data Deficient; NE = Not Evaluated.

Overall, the status of mangroves in the Warm Temperate Northwest Atlantic is assessed as **Critically Endangered (CR)**, with the caveat of substantial data gaps in mangrove distribution in this province and limitations of modelling their vulnerability to sea-level rise.

6. References

- Acosta-Velázquez J, Ochoa-Gómez J, Vázquez-Lule A, Guevara M. (2023). Changes in mangrove coverage classification criteria could impact the conservation of mangroves in Mexico. *Land Use Policy* 129 106651.
- Adame MF, Cormier N, Taillardat P, Iram N, Rovai A *et al.* (2024). Deconstructing the mangrove carbon cycle: gains, transformation, and losses. *Ecosphere* 15, e4806.
- Akbar MR, Arisanto PA, Sukirno BA, Merdeka PH, Priadhi MM, Zallesa S. (2020). Mangrove vegetation health index analysis by implementing NDVI (normalized difference vegetation index) classification method on sentinel-2 image data case study: Segara Anakan, Kabupaten Cilacap, IOP Conference Series: *Earth and Environmental Science* 584, 012069.
- Armitage AR, Highfield WE, Brody SD, Louchouarn P. (2015). The contribution of mangrove expansion to salt marsh loss on the Texas Gulf Coast. *PLoS One* 10, e0125404.
- Armitage AR, Weaver CA, Kominoski JS, Pennings SC. (2020). Resistance to hurricane effects varies among wetland vegetation types in the marsh-mangrove ecotone. *Estuaries and Coasts* 43, 960-970.
- Balke T, Bouma TJ, Horstman EM, Webb EL, Erftemeijer PL *et al.* (2011). Windows of opportunity: thresholds to mangrove seedling establishment on tidal flats. *Marine Ecology Progress Series* 440, 1-9.
- Bardou R, Parker JD, Feller IC, Cavanaugh KC. (2020). Variability in the fundamental versus realized niches of North American mangroves. *Journal of Biogeography* 48, 160-175.

- Bardou R, Osland MJ, Scyphers S, Shepard C, Aerni KE, *et al.* (2023). Rapidly change range limits in a warming world: critical data limitations and knowledge gaps for advancing understanding of mangrove range dynamics in the Southeastern USA. *Estuaries and Coasts* 46, 1123-1140.
- Borchert SM, Osland MJ, Enwright NM, Griffith KT. (2018). Coastal wetland adaptation to sea level rise: quantifying potential for landward migration and coastal squeeze. *Journal of Applied Ecology* 55, 2876-2887.
- Buchanan MK, Kulp S, Strauss B. (2022). Resilience of U.S. coastal wetlands to accelerating sea level rise. *Environmental Research Communications* 4, 061001.
- Bunting P, Rosenqvist A, Hilarides L, Lucas RM, Thomas N *et al.* (2022). Global Mangrove Extent Change 1996–2020: Global Mangrove Watch Version 3.0. *Remote Sensing*, 14, 3657.
- Cavanaugh KC, Kellner JR, Forde AJ, Gruner DS, Parker JD, *et al.* (2014). Pleward expansions of mangroves is a threshold response to decreased frequency of extreme cold events. *Proceedings of the National Academy of Sciences* 111, 723-727.
- Cavanaugh KC, Parker JD, Cook-Patton SC, Feller IC *et al.* (2015). Integrating physiological threshold experiments with climate modeling to project mangrove species' range expansion/. *Global Change Biology* 21, 1928-1938.
- Culligan N, Liu K-B, Ribble K, Ryu J, Dietz M. (2022). Sedimentary records of microplastic pollution from coastal Louisiana and their environmental implications. *Journal of Coastal Conservation* 26, 1.
- DeFries R, Achard F, Brown S, Herold M, Murdiyarso D. *et al.* (2007). Earth observations for estimating greenhouse gas emissions from deforestation in developing countries. *Environmental Science and Policy* 10 385-394.
- Dix N, Brockmeyer R, Chapman S, Angelini C, Kidd S, Eastman S, Radabaugh KR. (2021). Chapter 13: Northeast Florida. In: Coastal Habitat Integrated Mapping and Monitoring Program Report for the State of Florida. Radabaugh, KR, Moyer RP (Eds). *Florida Fish and Wildlife Conservation Commission Fish and Wildlife Research Institute Technical Report* No.21. https://myfwc.com/media/26620/chimmp-v2-ch13.pdf
- Doughty CL, Chapman SK, Cavanaugh KC, Fatoyinbo TL. Accepted. Uncovering mangrove range limits using very high resolution satellite imagery to detect fine-scale mangrove and saltmarsh habitats in dynamic coastal ecotones. *Remote Sensing in Ecology and Conservation*.
- Duke NC. (2016). Oil spill impacts on mangroves: recommendations for operational planning and action based on a global review. *Marine Pollution Bulletin* 109, 700-715.
- Elsey-Quirk T, Lynn A, Jacobs MD, Diaz R, Cronin JT *et al.* (2024). Vegetation dieback in the Mississippi River Delta triggered by acute drought and chronic relative sea-level rise. *Nature Communications* 15, 3518.
- Friess DA, Krauss KW, Horstman EM, Balke T, Bouma TJ *et al.* (2012). Are all intertidal wetlands naturally created equal? Bottlenecks, thresholds and knowledge gaps to mangrove and saltmarsh ecosystems. *Biological Reviews* 87, 346-366.
- Friess DA, Adame MF, Adams JB, Lovelock CE. (2022). Mangrove forests under climate change in a 2°C world. *WIREs Climate Change* 13, e792
- GBIF: The Global Biodiversity Information Facility. (2022). Species distribution records [Data set]. https://www.gbif.org [September 2022].

Giri C, Ochieng E, Tieszen LL, Zhu Z, Singh A et al. (2011). Status and distribution of mangrove forests of

the world using earth observation satellite data. Global Ecology and Biogeography 20, 154-159.

- Giri C, Long J, Poudel P. (2023). Mangrove forest cover change in the conterminous United States from 1980-2020. *Remote Sensing* 15, 5018.
- IUCN. (2012). IUCN Habitats classification scheme (3.1). International Union for Conservation of Nature [Data set]. https://www.iucnredlist.org/resources/habitat-classification-scheme.
- IUCN. (2022). The IUCN Red List of Threatened Species. (Version 2022-2). International Union for Conservation of Nature [Data set]. https://www.iucnredlist.org
- IUCN-CMP. (2022). Unified Classification of Direct Threats (3.3). *International Union for Conservation of Nature* [Data set]. https://www.iucnredlist.org/resources/threat-classification-scheme.
- Keith DA, Ferrer-Paris JR, Nicholson E, Kingsford RT. (Eds.) (2020). IUCN Global Ecosystem Typology 2.0: Descriptive profiles for biomes and ecosystem functional groups. *International Union for Conservation of Nature*. https://doi.org/10.2305/IUCN.CH.2020.13.en
- Kennedy JP, Dangremond EM, Hayes MA, Preziosi RF, Rowntree JK, Feller IC. (2020). Hurricanes overcome migration lag and shape intraspecific genetic variation beyond a poleward mangrove range limit. *Molecular Ecology* 29, 2583-2597.
- Krauss KW, Osland MJ. (2020). Tropical cyclones and the organization of mangrove forests: a review. Annals of Botany 125, 213-234.
- Krauss KW, McKee KL, Lovelock CE, Cahoon DR. Saintain N et al. (2014). How mangrove forests adjust to rising sea level. *New Phytologist* 202, 19-34.
- Kuhn AL, Kominoski JS, Armitage AR, Charles SP, Pennings SC *et al.* (2021). Buried hurricane legacies: increased nutrient limitation and decreased root biomass in coastal wetlands. *Ecosphere* 12, e03674.
- Lee CK, Duncan C, Nicholson E, Fatoyinbo TE, Lagomasino D *et al.* (2021). Mapping the Extent of Mangrove Ecosystem Degradation by Integrating an Ecological Conceptual Model with Satellite Data. *Remote Sensing* 13, 2047.
- Li G, Törnqvist TW, Dangendorf S. (2024). Real-world time-travel experiment shows ecosystem collapse due to anthropogenic climate change. *Nature Communications* 15, 1226.
- Macy A, Sharma S, Sparks E, Goff J, Heck KL *et al.* (2019). Tropicalization of the barrier islands of the northern Gulf of Mexico: a comparison of herbivory and decomposition rates between smooth cordgrass (Spartina alterniflora) and black mangrove (Avicennia germinans). *PLoS One* 14, e0210144.
- Maghsodian Z, Sanati AM, Tahmasebi S, Shahriari MH, Ramavandi B., (2022). Study of microplastics pollution in sediments and organisms in mangrove forests: a review. *Environmental Research* 208, 112725.
- Martinez M, Osland MJ, Grace JB, Enwright NM, Stagg CL *et al.* (2024). Integrating remote sensing with ground-based observations to quantify the effects of an extreme freeze event on black mangroves (Avicennia germinans) at the landscape scale. *Ecosystems* 27, 45-60.
- McKee KL, Vervaeke WC. (2018). Will fluctuations in salt marsh-mangrove dominance alter vulnerability of a subtropical wetland to sea-level rise? *Global Change Biology* 24, 1224-1238.
- Mendelssohn IA, Andersen GL, Baltz DM, Caffey RH, Carman KR *et al.* (2012). Oil Impacts on coastal wetlands: implications for the Mississippi River Delta ecosystem after the Deepwater Horizon oil spill. *BioScience* 62, 562-574.

Middleton B, Devlin D, Proffitt E, McKee K, Cretini KF. (2008). Characteristics of mangrove swamps

managed for mosquito control in eastern Florida, USA. Marine Ecology Progress Series 271, 117-129.

- Mo Y, Simard M, Hall JW. (2023). Tropical cyclone risk to global mangrove ecosystems: potential future regional shifts. *Frontiers in Ecology and the Environment* 21, 269-274.
- Morris JT, Langley JA, Vervaeke WC, Dix N, Feller IC *et al.* (2023). Mangrove trees outperform saltmarsh grasses in building elevation but collapse rapidly under high rates of sea-level rise. *Earth's Future*. 11. 10.1029/2022EF003202.
- Murray NJ, Keith DA, Tizard R, Duncan A, Htut WT *et al.* (2020). Threatened Ecosystems of Myanmar. An IUCN Red List of Ecosystems Assessment. Version 1.0. *Wildlife Conservation Society*. ISBN: 978-0-9903852-5-7
- Osland MJ, Feher LC, López-Portillo J, Day RH, Suman DO *et al.* (2018). Mangrove forests in a rapidly changing world: global change impacts and conservation opportunities along the Gulf of Mexico coast. *Estuarine, Coastal and Shelf Science* 214, 120-140.
- Osland MJ, Day RH, Michot TC. (2020a). Frequency of extreme freeze events controls the distribution and structure of black mangroves (Avicennia germinans) near their northern range limit in coastal Louisiana. *Diversity and Distributions* 26, 1366-1382.
- Osland MJ, Day RH, Hall CT, Feher LC, Armitage AR *et al.* (2020b). Temperature thresholds for black mangrove (Avicennia germinans) freeze damage, mortality and recovery in North America: refining tipping points for range expansion in a warming climate. *Journal of Ecology* 108, 654-665.
- Osland MJ, Chivoiu B, Enwright NM, Thorne KM, Guntenspergen GR et al. (2022). Migration and transformation of coastal wetlands in response to rising seas. *Science Advances* 8, 5174.
- Parkinson RW. (2024). Horizontal Rates of Wetland Migration Appear Unlikely to Keep Pace with Shoreline Transgression under Conditions of 21st Century Accelerating Sea Level Rise along the Mid-Atlantic and Southeastern USA. *Coasts* 4, 213-225.
- Pennings SC, Glazner RM, Hughes ZJ, Kominoski JS, Armitage AR.(2021). Effects of mangrove cover on coastal erosion during a hurricane in Texas, USA. *Ecology* 102, e03309.
- Reed D, Wang Y, Meselhe E, White E.(2020). Modeling wetland transitions and loss in coastal Louisiana under scenarios of future relative sea-level rise. *Geomorphology* 352, 106991.
- Rovai AS, Twilley RR, Castañeda-Moya E, Riul P, Cifuentes-Jara M *et al.* (2018). Global controls on carbon storage in mangrove soils. *Nature Climate Change* 8, 534-538.
- Rovai AS, Twilley RR, Castañeda-Moya E, Midway SR, Friess DA *et al.* (2021). Macroecological patterns of forest structure and allometric scaling in mangrove forests. *Global Ecology and Biogeography* 30, 1000-1013.
- Saintilan N, Kovalenko KE, Guntenspergen G, Rogers K, Lynch JC *et al.* (2022). Constraints on the adjustment of tidal marshes to accelerating sea level rise. *Science* 377, 7872.
- Scheffel WA, Heck KL, Cebrian J, Johnson M, Byron D. (2013). Range expansion of black mangroves (Avicennia germinans) to Mississippi barrier islands. *Gulf of Mexico Science* 2013, 79-82.
- Schuerch M, Spencer T, Temmerman S, Kirwan ML, Wolff C. *et al.* (2018). Future response of global coastal wetlands to sea-level rise. *Nature* 561, 231-234.
- Shruti VC, Pérez-Guevara, Kutralam-Muniasamy G. (2021). The current state of microplastic pollution in the world's largest gulf and its future directions. *Environmental Pollution* 291, 118142.

Sloan S, Pelletier J. (2012). How accurately may we project tropical forest-cover change? A validation of a

forward-looking baseline for REDD. Global Environmental Change 22, 440-453.

- Snyder CM, Feher LC, Osland MJ, Miller CJ, Hughes AR *et al.* (2022). The distribution and structure of mangroves (Avicennia germinans and Rhizophora mangle) near a rapidly changing range limit in the northeastern Gulf of Mexico. *Estuaries and Coasts* 45, 181-195.
- Spalding MD, Fox HE, Allen GR, Davidson N, Ferdaña ZA. *et al.* (2007). Marine ecoregions of the world: bioregionalization of coastal and shelf areas. *BioScience* 57, 573-583.
- St. Johns River Water Management District. (2018). 2014 Land cover update: Photointerpretation Key.
Revised March 2018.
https://www.arcgis.com/home/item.html?id=7fbe3643d8cb45d2868953ee622d834a
- Stuart SA, Choat B, Martin KC, Holbrook NM, Ball MC. (2006). The role of freezing in setting the latitudinal limits of mangrove forests/ *New Phytologist* 173, 576-583.
- Teo HC, Tan NH, Zheng Q, Lim AJ, Sreekar R *et al.* (2023). Uncertainties in deforestation emission baseline methodologies and implications for carbon markets. *Nature Communications* 14, 8277.
- Tomlinson PB. (1986). The Botany of Mangroves. Cambridge University Press.
- Valderrama L, Troche C, Rodriquez MT, Marquez D, Vázquez B *et al.* (2014). Evaluation of mangrove cover changes in Mexico during the 1970–2005 period. *Wetlands* 34, 747-758.
- White ED, Reed DJ, Meselhe EA. (2019). Modeled sediment availability, deposition, and decadal land change in coastal Louisiana marshes under future relative sea level rise scenarios. *Wetlands* 29, 1233-1248.
- Worthington TA, Spalding MD. (2018). Mangrove Restoration Potential: A global map highlighting a critical opportunity. *Apollo University of Cambridge Repository*.
- Worthington, TA, Zu Ermgassen PS, Friess DA, Krauss KW, Lovelock CE, *et al.* (2020). A global biophysical typology of mangroves and its relevance for ecosystem structure and deforestation. *Scientific Reports* 10, 14652.
- Xi D, Lin N, Gori A. (2023). Increasing sequential tropical cyclone hazards along the US East and Gulf coasts. *Nature Climate Change* 13, 258-265.
- Ximenes AR, Cavanaugh KC, Arvor D, Murdiyarso D, Thomas N *et al.* (2023). A comparison of global mangrove maps: Assessing spatial and bioclimatic discrepancies at poleward range limits. *Science of the Total Environment* 860, 160380.
- Zamora-Tovar C, Fierro-Cabo A. Accepted. Agenda de investigación para el manejo sustentable del manglar en Tamaulipas, México. *Madera y Bosques*
- Zamora-Tovar C. 2018. *Ecological patterns of the Tamaulipas mangrove*. [Unpublished doctoral thesis]. Autonomous University of Tamaulipas.
- Zamora-Tovar C, Basáñez-Muñoz AJ, Manzano-Banda JI, Fierro-Cabo A. (2024). Manglares. In: La biodiversidad en Tamaulipas. Estudio de Estado. Vol. I. CONABIO, México, pp. 327-342.

Authors:

Friess, D.A., Suárez, E.L., Armitage, A.R., Doughty, C., Feher, L.C., Feller, I.C., Fierro, A., Radabaugh, K., Simpson, L.T., Vervaeke, W.C. & Zamora-Tovar, C.

Acknowledgments

We thank Ken Krauss for input into this deliberative process, the IUCN SSC Mangrove Specialist Group and the Global Mangrove Alliance Science Working group, for their support in the delineation of the level 4 mangrove units that were the basis for this analysis, José Rafael Ferrer-Paris for his contribution to the production of the general ecosystem description template for the RLE mangrove assessments, and Thomas Worthington for providing the spatial data on mangrove degradation. DF thanks Michael and Mathilda Cochran for endowing the Cochran Family Professorship in Earth and Environmental Sciences at Tulane University, which supported this study.

Peer revision:

Donald Macintosh Marcos Valderrábano

Web portal:

http://iucnrle.org/

Disclaimer:

The designation of geographical entities in this publication, and the presentation of the material, do not imply the expression of any opinion whatsoever on the part of IUCN concerning the legal status of any country, territory, or area, or of its authorities, or concerning the delimitation of its frontiers or boundaries.

The views expressed in this publication do not necessarily reflect those of IUCN or other participating organisations.

7. Appendices

1. List of Key Mangrove Species

List of plant species considered true mangroves according to Red List of Threatened Species (RLTS) spatial data (IUCN, 2022). We included species whose range maps intersected with the boundary of the marine provinces described in the distribution section.

Class	Order	Family	Scientific name	RLTS category
Magnoliopsida	Lamiales	Acanthaceae	Avicennia germinans	LC
Magnoliopsida	Malpighiales	Rhizophoraceae	Rhizophora mangle	LC
Magnoliopsida	Myrtales	Combretaceae	Laguncularia racemosa	LC

2. List of Associated Species

List of taxa that are associated with mangrove habitats in the Red List of Threatened Species (RLTS) database (IUCN, 2022). We included only species with entries for Habitat 1.7: "Forest - Subtropical/Tropical Mangrove Vegetation Above High Tide Level" or Habitat 12.7 for "Marine Intertidal - Mangrove Submerged Roots", and with presence recorded as "Extant", "Possibly Extant" or "Possibly Extinct", Origin recorded as "Native" or "Reintroduced", with any value of Seasonality except "Passage", suitability recorded as "Suitable", and with "Major Importance" recorded as "Yes". The common names are those shown in the RLTS, except common names in brackets, which are from other sources.

Class	Order	Family	Scientific name	RLTS category	Common name
Actinopterygii	Albuliformes	Albulidae	Albula vulpes	NT	Bonefish
Actinopterygii	Anguilliformes	Muraenidae	Gymnothorax funebris	LC	Green moray
Actinopterygii	Anguilliformes	Ophichthidae	Ahlia egmontis	LC	Key worm eel
Actinopterygii	Beloniformes	Belonidae	Strongylura notata	LC	Redfin needlefish
Actinopterygii	Beloniformes	Belonidae	Strongylura timucu	LC	Timucu
Actinopterygii	Clupeiformes	Clupeidae	Jenkinsia lamprotaenia	LC	Dwarf round herring
Actinopterygii	Cyprinodontiformes	Fundulidae	Fundulus similis	LC	Longnose killifish
Actinopterygii	Cyprinodontiformes	Rivulidae	Kryptolebias marmoratus	LC	Mangrove rivulus
Actinopterygii	Elopiformes	Elopidae	Elops saurus	LC	Northern ladyfish
Actinopterygii	Gobiiformes	Eleotridae	Dormitator maculatus	LC	Fat sleeper
Actinopterygii	Gobiiformes	Eleotridae	Erotelis smaragdus	LC	Emerald sleeper
Actinopterygii	Gobiiformes	Eleotridae	Gobiomorus dormitor	LC	Bigmouth sleeper
Actinopterygii	Gobiiformes	Eleotridae	Guavina guavina	LC	Guavina
Actinopterygii	Gobiiformes	Gobiidae	Bathygobius curacao	LC	Notchtongue goby

Class	Order	Family	Scientific name	RLTS category	Common name
Actinopterygii	Gobiiformes	Gobiidae	Ctenogobius smaragdus	LC	Emerald goby
Actinopterygii	Gobiiformes	Gobiidae	Ctenogobius stigmaturus	LC	Spottail goby
Actinopterygii	Gobiiformes	Gobiidae	Lophogobius cyprinoides	LC	Crested goby
Actinopterygii	Perciformes	Centropomidae	Centropomus mexicanus	LC	Largescale fat snook
Actinopterygii	Perciformes	Epinephelidae	Epinephelus itajara	VU	Atlantic goliath grouper
Actinopterygii	Perciformes	Epinephelidae	Mycteroperca acutirostris	LC	Comb grouper
Actinopterygii	Perciformes	Epinephelidae	Mycteroperca interstitialis	VU	Yellowmouth grouper
Actinopterygii	Perciformes	Epinephelidae	Mycteroperca phenax	DD	Scamp
Actinopterygii	Perciformes	Gerreidae	Diapterus auratus	LC	Irish mojarra
Actinopterygii	Perciformes	Gerreidae	Eucinostomus harengulus	LC	Tidewater mojarra
Actinopterygii	Perciformes	Gerreidae	Eucinostomus havana	LC	Bigeye mojarra
Actinopterygii	Perciformes	Gerreidae	Eugerres awlae	LC	Maracaibo mojarra
Actinopterygii	Perciformes	Gerreidae	Eugerres plumieri	LC	Striped mojarra
Actinopterygii	Perciformes	Gerreidae	Gerres cinereus	LC	Yellow fin mojarra
Actinopterygii	Perciformes	Pomacentridae	Stegastes leucostictus	LC	Beaugregory
Actinopterygii	Perciformes	Sciaenidae	Sciaenops ocellatus	LC	Red drum
Actinopterygii	Perciformes	Serranidae	Hypoplectrus unicolor	LC	Butter hamlet
Actinopterygii	Perciformes	Sparidae	Archosargus rhomboidalis	LC	Sea bream
Actinopterygii	Perciformes	Sparidae	Lagodon rhomboides	LC	Pinfish
Actinopterygii	Pleuronectiformes	Bothidae	Bothus lunatus	LC	Plate fish
Anthozoa	Scleractinia	Faviidae	Manicina areolata	LC	Rose coral
Anthozoa	Scleractinia	Oculinidae	Oculina diffusa	LC	Diffuse ivory bush coral
Anthozoa	Scleractinia	Poritidae	Porites furcata	LC	Branched finger coral
Anthozoa	Scleractinia	Poritidae	Porites porites	LC	Finger coral
Aves	Accipitriformes	Accipitridae	Buteo brachyurus	LC	Short-tailed hawk
Aves	Accipitriformes	Accipitridae	Buteogallus urubitinga	LC	Great black hawk
Aves	Accipitriformes	Accipitridae	Elanoides forficatus	LC	Swallow-tailed kite

Class	Order	Family	Scientific name	RLTS category	Common name
Aves	Accipitriformes	Accipitridae	Haliaeetus leucocephalus	LC	Bald eagle
Aves	Anseriformes	Anatidae	Nomonyx dominicus	LC	Masked duck
Aves	Caprimulgiformes	Caprimulgidae	Nyctidromus albicollis	LC	Pauraque
Aves	Ciconiiformes	Ciconiidae	Mycteria americana	LC	Wood stork
Aves	Columbiformes	Columbidae	Zenaida asiatica	LC	White-winged dove
Aves	Coraciiformes	Alcedinidae	Chloroceryle amazona	LC	Amazon kingfisher
Aves	Coraciiformes	Alcedinidae	Chloroceryle americana	LC	Green kingfisher
Aves	Coraciiformes	Alcedinidae	Megaceryle alcyon	LC	Belted kingfisher
Aves	Coraciiformes	Alcedinidae	Megaceryle torquata	LC	Ringed kingfisher
Aves	Cuculiformes	Cuculidae	Coccyzus minor	LC	Mangrove cuckoo
Aves	Cuculiformes	Cuculidae	Crotophaga ani	LC	Smooth-billed ani
Aves	Falconiformes	Falconidae	Micrastur semitorquatus	LC	Collared forest- falcon
Aves	Galliformes	Cracidae	Ortalis vetula	LC	Plain chachalaca
Aves	Gruiformes	Aramidae	Aramus guarauna	LC	Limpkin
Aves	Gruiformes	Rallidae	Rallus crepitans	LC	Clapper rail
Aves	Passeriformes	Corvidae	Aphelocoma californica	LC	Western scrub-jay
Aves	Passeriformes	Furnariidae	Sittasomus griseus	LC	Western olivaceous woodcreeper
Aves	Passeriformes	Furnariidae	Xiphorhynchus flavigaster	LC	Ivory-billed woodcreeper
Aves	Passeriformes	Hirundinidae	Stelgidopteryx serripennis	LC	Northern rough- winged swallow
Aves	Passeriformes	Parulidae	Geothlypis trichas	LC	Common yellowthroat
Aves	Passeriformes	Parulidae	Helmitheros vermivorum	LC	Worm-eating warbler
Aves	Passeriformes	Parulidae	Parkesia noveboracensis	LC	Northern waterthrush
Aves	Passeriformes	Parulidae	Protonotaria citrea	LC	Prothonotary warbler
Aves	Passeriformes	Parulidae	Setophaga discolor	LC	Prairie warbler
Aves	Passeriformes	Parulidae	Setophaga dominica	LC	Yellow-throated warbler
Aves	Passeriformes	Parulidae	Setophaga ruticilla	LC	American redstart

Class	Order	Family	Scientific name	RLTS category	Common name
Aves	Passeriformes	Polioptilidae	Polioptila caerulea	LC	Blue-grey gnatcatcher
Aves	Passeriformes	Tyrannidae	Myiarchus tyrannulus	LC	Brown-crested flycatcher
Aves	Passeriformes	Tyrannidae	Tyrannus dominicensis	LC	Grey kingbird
Aves	Passeriformes	Vireonidae	Vireo altiloquus	LC	Black-whiskered vireo
Aves	Passeriformes	Vireonidae	Vireo flavoviridis	LC	Yellow-green vireo
Aves	Pelecaniformes	Ardeidae	Ardea herodias	LC	Great blue heron
Aves	Pelecaniformes	Ardeidae	Butorides striata	LC	Green-backed heron
Aves	Pelecaniformes	Ardeidae	Cochlearius cochlearius	LC	Boat-billed heron
Aves	Pelecaniformes	Ardeidae	Egretta caerulea	LC	Little blue heron
Aves	Pelecaniformes	Ardeidae	Egretta rufescens	NT	Reddish egret
Aves	Pelecaniformes	Ardeidae	Egretta tricolor	LC	Tricolored heron
Aves	Pelecaniformes	Ardeidae	Ixobrychus exilis	LC	Least bittern
Aves	Pelecaniformes	Threskiornithidae	Eudocimus albus	LC	White ibis
Aves	Piciformes	Picidae	Campephilus guatemalensis	LC	Pale-billed woodpecker
Aves	Piciformes	Picidae	Colaptes auratus	LC	Yellow-shafted flicker
Aves	Piciformes	Picidae	Colaptes cafer	LC	Red-shafted flicker
Aves	Piciformes	Picidae	Dryobates scalaris	LC	Ladder-backed woodpecker
Aves	Psittaciformes	Psittacidae	Amazona oratrix	EN	Yellow-headed amazon
Aves	Suliformes	Fregatidae	Fregata magnificens	LC	Magnificent frigatebird
Chondrichthyes	Carcharhiniformes	Carcharhinidae	Negaprion brevirostris	VU	Lemon shark
Chondrichthyes	Rhinopristiformes	Pristidae	Pristis pectinata	CR	Smalltooth sawfish
Gastropoda	Cycloneritida	Neritidae	Vitta virginea	LC	Virgin nerite
Gastropoda	Ellobiida	Ellobiidae	Melampus coffeus	LC	Coffee melampus
Gastropoda	Sorbeoconcha	Potamididae	Cerithidea pliculosa	LC	Horn shell
Insecta	Odonata	Libellulidae	Erythrodiplax berenice	LC	Seaside dragonlet
Magnoliopsida	Myrtales	Combretaceae	Conocarpus erectus	LC	Silver-leaved buttonwood
Mammalia	Carnivora	Felidae	Leopardus pardalis	LC	Ocelot
Mammalia	Carnivora	Felidae	Panthera onca	NT	Jaguar

Class	Order	Family	Scientific name	RLTS category	Common name
Mammalia	Carnivora	Procyonidae	Procyon lotor	LC	Northern raccoon
Mammalia	Cetartiodactyla	Cervidae	Odocoileus hemionus	LC	Mule deer
Mammalia	Cetartiodactyla	Tayassuidae	Pecari tajacu	LC	Collared peccary
Mammalia	Didelphimorphia	Didelphidae	Didelphis virginiana	LC	Virginia opossum
Polypodiopsida	Polypodiales	Pteridaceae	Acrostichum danaeifolium	LC	Na
Reptilia	Squamata	Iguanidae	Ctenosaura acanthura	LC	Veracruz spiny- tailed iguana
Reptilia	Testudines	Emydidae	Malaclemys Terrapin	VU	Diamondback Terrapin