# **IUCN RED LIST**

# ECOSYSTEMS ASSESSMENTS

www.iucnrle.org

# Mangroves of the Sunda Shelf VU

# Donald J. Macintosh <sup>1,2</sup>, Ena L. Suárez<sup>3</sup>, Frida Sidik<sup>4</sup>, Pham Trong Thinh<sup>5</sup>, Gianluca Polgar<sup>6</sup>, Maeve Nightingale<sup>7</sup> & Marcos Valderrábano<sup>3</sup>

<sup>1</sup> School of Environment, Resources and Development, Asian Institute of Technology, Pathum Thani 12120, Thailand.

<sup>2</sup> Red List of Ecosystems Adviser, International Union for Conservation of Nature IUCN, Gland 1196, Switzerland.

<sup>3</sup> Red List of Ecosystems Team, International Union for Conservation of Nature IUCN, Gland 1196, Switzerland.

<sup>4</sup> Research Centre for Oceanography, National Research & Innovation Agency (BRIN), Jakarta 10340, Indonesia.

<sup>5</sup> Southern Forest inventory and planning Sub-Institute, HCMC, Viet Nam.

<sup>6</sup> Department for Innovation in Biological, Agrofood and Forest systems, University of Tuscia, Viterbo 01100, Italy.

<sup>7</sup> International Union for Conservation of Nature IUCN Asia Regional Office, Bangkok 10110, Thailand.

#### Abstract

The 'Mangroves of the Sunda Shelf' is a regional ecosystem subgroup (level 4 unit of the IUCN Global Ecosystem Typology in the Sunda Shelf province. It includes intertidal forests and shrublands of the marine regions of the Malacca Straits, Gulf of Thailand, southern Viet Nam and the Sunda Shelf/Java Sea. This province has a tropical climate with protracted rainfall that provides very favourable conditions for mangroves. The rich mangrove biota includes 49 species of true mangrove plants and many mangrove-associated taxa. Five mangrove species are in the IUCN Red List of threatened species.

Mangroves in the Sunda Shelf province had a mapped extent in 2020 of 12,350 km<sup>2</sup>, representing 8.4% of the global mangrove resource by area. The main threats to mangroves are conversion for agricultural and aquaculture use, or for coastal infrastructure development. These practices impact on the remaining mangroves through coastal erosion, land subsidence and pollution. Climate change (especially sea-level rise) is an additional and serious threat.

Today the Sunda Shelf mangroves cover  $\approx$  35% less than our broad estimations for 1970, based on country level studies; however, the rate of area loss slowed to -4.8% from 1996 to 2020 and has decelerated further since 2010. The Sunda Shelf mangrove area is estimated to decrease by 13.7% over the next 50 years. Moreover, we estimate that 3.4% of the mangroves are undergoing degradation, and this could rise to 10% over a 50-year period, based on an analysis of the decay of vegetation indexes. These estimates are very conservative; however, no other data sources were available to measure environmental degradation at the province level. More than 30% of the Sunda Shelf mangrove extent could be submerged by 2070 due to sea-level rise.

Overall, the Sunda Shelf mangrove ecosystem is assessed as **Vulnerable (VU)** under subcriteria A1 and C2.

#### Citation:

Macintosh, D. J., Suárez, E. L., Sidik, F., Pham, T.T., Polgar, G., Nightingale, M., & Valderrábano, M. (2023). *`IUCN Red List of Ecosystems, Mangroves of the Sunda Shelf'*.

#### **Corresponding author:**

Email: marcos.valderrabano@iucn.org

#### **Keywords:**

Mangroves; IUCN Red List of Ecosystems; ecosystem collapse; threats, Vulnerable.

Ecosystem classification: MFT1.2 Intertidal forests and shrublands Assessment's distribution: The Sunda Shelf province Summary of the assessment:						
Criterion	Α	В	С	D	E	Overall
Subcriterion 1	VU	LC	DD	DD	NE	
Subcriterion 2	LC	LC	VU	LC	NE	VU
Subcriterion 3 <b>DD LC DD DD NE</b> CR: Critically Endangered, EN: Endangered, VU: Vulnerable, NT: NearThreatened, LC: Least Concern, DD Data Deficient, NE: Not Evaluated						

# Mangroves of The Sunda Shelf VU

# 1. Ecosystem Classification

IUCN Global Ecosystem Typology (version 2.1, Keith et al. 2022):

Transitional Marine-Freshwater-Terrestrial realm

MFT1 Brackish tidal biome

MFT1.2 Intertidal forests and shrublands

MFT1.2\_4\_MP\_26 Mangroves of the Sunda Shelf

# IUCN Habitats Classification Scheme (Version 3.1, <u>IUCN 2012)</u>:

1 Forest

1.7 Forest – Subtropical/tropical mangrove vegetation above high tide level

# 12 Marine Intertidal

12.7 Mangrove Submerged



Lush mangrove forest typical of the Sunda Shelf province in Koh Kong Province, Cambodia. The vegetation comprises of planted and naturally-regenerating Rhizophora species after mangrove charcoal production was banned (Photo credit: Don Macintosh).

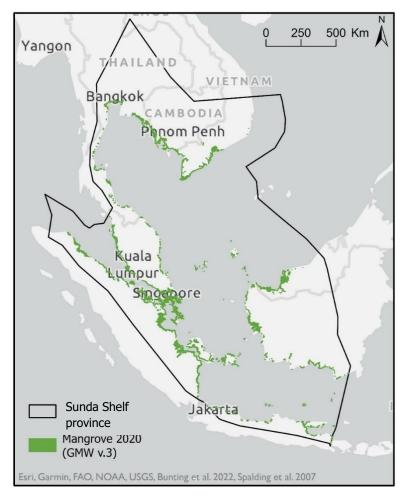


Pioneer mangrove forest dominated by Avicennia marina in West Kalimantan, Indonesia (Photo credit: I Wayan Eka Dharmawan).



A mangrove inlet used as a natural harbour for small fishing boats at Gresik, northern coast of East Java. Traditional coastal communities are still closely associated with mangroves right across the Sunda Shelf province (Photo credit: Frida Sidik).

# 2. Ecosystem Description



# **Spatial distribution**

The 'Mangroves of the Sunda Shelf' includes intertidal forest and shrublands of the following marine ecoregions: The Gulf of Thailand, Malacca Straits, Southern Viet Nam and Sunda Shelf/Java Sea that extend across six countries and territories of Southeast Asia (Indonesia, Thailand, Cambodia, Malaysia, Singapore and Viet Nam). Mangrove extent in this region was estimated to be 12,350 km<sup>2</sup> in 2020 corresponding to a - 4.8% net loss of area since 1996 (from Bunting *et al.* (2022)). The Sunda Shelf mangroves contribute 8.4% of the global mangrove resource by area.

### **Biotic Components of the Ecosystem (Characteristic native biota)**

The biota of 'Mangroves of the Sunda Shelf' is highly diverse compared to other provinces, with 49 true mangrove tree species plus other mangrove-associated plant species (IUCN, 2022). There are five threatened mangrove tree species in the IUCN Red List of Threatened Species (RLTS) database (IUCN, 2022): *Avicennia rumphiana* (Vulnerable, VU), *Bruguiera hainesii* (Critically Endangered, CR), *Heritiera fomes* (Endangered, EN), *Heritiera globosa* (EN) and *Sonneratia griffithii* (CR).

The mangrove fauna in the Sunda Shelf province is particularly rich and productive, with many species of crabs, molluscs, insects, and other invertebrates reported (e.g., Berry, 1972; Murphy, 1990). Up to 60 crabs per square metre have been counted on mangrove soils (Macintosh, 1984). The mangrove avian and fish faunas

are also highly diverse; for example, more than 100 fish species and 150 bird species have been recorded in the Matang mangroves in Perak, Peninsular Malaysia (Abdullah, 2009).

There are at least 108 animal species in the taxa Actinopterygii, Aves, Chondrichthyes, Gastropoda, Insecta, Liliopsidae, Magnoliopsidae, Mammalia and Reptilia that have been associated with mangrove habitats in the IUCN RLTS database (IUCN, 2022) and have natural history collection records or observations within the distribution of this unit (GBIF, 2021). There are 16 threatened animal species, including the Critically Endangered (CR) Indochinese leopard (*Panthera pardus* ssp. *delacouri*); birds: e.g., silvery pigeon (*Columba argentina*, CR) and milky stork (*Mycteria cinerea*, Endangered, EN); and fishes: e.g., large-tooth sawfish (*Pristis pristis*, CR) and Bleeker's stingray (*Pateobatis bleekeri*, EN).

#### Abiotic components of the ecosystem

Regional mangrove distributions are influenced by interactions among landscape position, rainfall, hydrology, sea-level, sediment dynamics, shore subsidence and storm-driven processes. As in other provinces, rainfall/freshwater and sediment supply from rivers and tidal currents promote mangrove establishment and persistence, while waves and strong tidal currents destabilise and erode mangrove substrata, thereby mediating local-scale dynamics in ecosystem distributions. High rainfall reduces salinity stress and increases nutrient loading from adjacent catchments, while tidal flushing also regulates salinity.

Many coastal areas of the Sunda Shelf province provide highly favourable physical conditions for mangroves. The climate is tropical and mainly equatorial with intense and protracted rainfall. Moreover, the Sunda Shelf is a large, shallow and enclosed marine area bordered by coastlines sheltered from oceanic forces by the landmasses of Indonesia and Malaysia, while the Gulf of Thailand coastline is also very sheltered. Within sheltered deltas and estuaries, the sediments consist mainly of fine-grained silt and clay particles; elsewhere the sediment composition includes various amounts of sand to form sandy mud to muddy sand substrata (e.g., Sasekumar, 1994). Average soil and water salinity conditions are moderate, being typically around 30 ppt NaCl, with significantly lower salinities that are highly favourable for mangrove tree growth prevailing during wet season months.

The Sunda Shelf province includes large deltas (Chao Paya in Thailand, Mekong Delta in Viet Nam) and major river estuaries (e.g., Perak and Selangor rivers in Malaysia, Siak River in Sumatra, Dong Nai River in Viet Nam). Large quantities of freshwater and alluvial sediments are brought to the coast by these riverine systems, where the nutrient-rich alluvium settles to form mud banks and mudflats providing an ideal substratum for mangroves to colonise and grow on. Based on the typology of Worthington *et al.* (2020), the mangroves in the Sunda Shelf province can be classified as mainly deltaic and estuarine, with some open coast fringing formations.

### 3. Ecosystem Threats and Vulnerabilities

#### Main threatening process and pathways to degradation

The Sunda Shelf mangrove ecosystem faces multiple threats and there has been a significant loss of mangrove habitat in all the countries within this province due to past conversion for agriculture (e.g., oil palm) or aquaculture (especially shrimp farming); and now increasingly for coastal infrastructure development. Illegal

mangrove forest logging for wood/charcoal or land clearance continues to be a major issue, especially in Indonesia. Coastal shrimp farming, and agricultural irrigation systems that reduce coastal sediment deposition, can also cause soil erosion, thereby threatening adjacent mangroves indirectly. Similarly, coastal infrastructure (ports, harbours, seawalls or roads) can also cause erosion along mangrove-fringed coastlines by disrupting sediment-bearing currents. Mining in or near mangroves for tin or sand can also degrade mangroves either directly, or indirectly by causing erosion.

Multiple impacts in the form of coastal erosion, land subsidence, flooding and pollution (e.g., from shrimp farms) threaten mangroves in some locations of the Sunda Shelf province, such as the inner Gulf of Thailand and northern coast of central Java (Naohiro *et al.*, 2012; Hakim *et al.*, 2021). Wastewater and plastic pollution are becoming serious threats near coastal industrial and urban centres. The accumulation of plastic waste in mangrove forests is a global threat that is particularly acute in this province because the countries concerned are major producers and consumers of plastic products (Marks *et al.*, 2020). Oil spills are a high risk to mangroves along the Malacca Straits due to the large number of cargo vessels that use this major waterway.

Climate change is a more recent and growing threat to mangrove ecosystems, especially their exposure to more frequent and severe storms and sea-level rise. Although the Sunda Shelf province does not usually experience cyclones (they have occurred rarely in southern Viet Nam and Thailand), tropical storms causing storm surges and flooding are quite common and can damage mangroves. Sea-level rise coupled with coastal squeeze is threatening mangroves in many areas of the province, particularly along the northern coast of Java, the inner Gulf of Thailand and the Mekong Delta, which have extremely low-lying topographies. However, compared to other coastal ecosystems, mangroves are often less vulnerable to sea-level rise provided sediment flows are sufficient for mangrove development to keep pace with sea-level rise (Schuerch *et al.*, 2018).



Integrated mangrove aquaculture ("silvofishery"), a traditional and largely sustainable economic use of mangroves in the Sunda Shelf province, as here in Central Java (Photo credit: Frida Sidik).



Mangroves converted for agriculture (oil-palm plantations) and aquaculture (shrimp farms) in Selangor State, Peninsular Malaysia; m = mangroves (Photo credit: Gianluca Polgar).



Mangrove converted to housing and shrimp farms leading to coastal erosion and flooding exacerbated by sea-level rise in Demak Regency, Central Java, Indonesia (Photo credit: Don Macintosh).



Large-scale coastal land reclamation and mangrove conversion for urban and industrial development near Jakarta, northwest coast of Java, Indonesia (Photo credit: Frida Sidik).



Illegal mangrove forest logging for wood/charcoal and land conversion (to aquaculture ponds) in Porong, East Java, Indonesia (Photo credit: Frida Sidik).



An abandoned tin mining site in mangrove forest in Belitung Island, where the local communities have started to rehabilitate the area to convert it back to mangroves (Photo credit: Frida Sidik).

# Definition

Mangroves are highly dynamic plant communities with species distributions adjusting to local changes in tidal regimes and inundation, salinity gradients or sedimentation processes. Changes that disrupt these dynamics can impact on key mangrove ecological functions. Thus, ecosystem collapse may occur under any of the following: a) changes in climatic conditions that restrict recruitment and survival of diagnostic true mangroves; b) changes in river and other freshwater inputs and/or waves and tidal currents that destabilise and erode sediments/soils and disrupt recruitment and growth; c) changes in salinity, or pollution, leading to stress on mangroves. Ecosystem collapse is considered to occur when the tree cover of diagnostic species of true mangroves declines to zero (100% loss).



A large area of dead and dying mangrove forest resulting from coastal erosion and climate change in Koh Kong Province, Cambodia (Photo credit: Don Macintosh).

Mortality of mangrove plants and animals can be caused by habitat loss due to coastal land conversion or erosion, osmotic stress (high salinity), chemical toxicity from pollutants, or physical smothering by excess amounts of sediments released from erosion sites and shrimp farms, or by oil spills (Polgar and Jafar, 2018). The direct and indirect impacts from conversion of mangroves to other forms of land use, plus climate change in the form of sea-level rise, are the principal causes of mangrove ecosystem collapse in the Sunda Shelf province. Coastal erosion caused by mangrove conversion is particularly serious in this province.

# **Threat Classification**

IUCN Threat Classification (version 3.3, IUCN 2022) relevant to mangroves of the Sunda Shelf province:

1 Residential & Commercial Development 1.1 Housing & Urban Areas 1.2 Commercial & Industrial Areas 1.3 Tourism & Recreation Areas 2 Agriculture & Aquaculture 2.4 Marine & Freshwater aquaculture 2.4.1 Subsistence/Artisanal Aquaculture 2.4.2 Industrial Aquaculture 4 Transportation & Service Corridors 4.1 Roads & Railroads 5 Biological Resource Use 5.1 Hunting & Collecting Terrestrial Animals 5.3 Logging & Wood Harvesting 5.4 Fishing & Harvesting Aquatic Resources 7 Natural System modifications 7.2 Dams & Water Management/Use 8 Invasive & Other Problematic Species, Genes & Diseases 8.1 Invasive Non-Native/Alien Species/Diseases 9 Pollution 9.1 Domestic & Urban Wastewater 9.1.1 Sewage 9.1.2 Run-off 9.2 Industrial & Military Effluents 9.2.1 Oil Spills 9.3 Agricultural & Forestry Effluents 9.3.1 Nutrient Loads 9.3.2 Soil Erosion, Sedimentation 9.4 Garbage & Solid Waste 10 Geological events 10.2 Earthquakes/Tsunamis 11 Climate Change & Severe Weather 11.1 Habitat Shifting & Alteration 11.4 Storms & Flooding 11.5 Other Impacts (Sea-level rise)

# 4. Ecosystem Assessment

# **Criterion A: Reduction in Geographic Distribution**

Subcriterion A1 measures the trend in ecosystem extent during the last 50-year time window. Unfortunately, there is currently no common regional dataset that provides information for the entire target area in 1970. However, country-level estimates of mangrove extent can be used to extrapolate the trend between 1970 and

2020. Accordingly, we compiled reliable published sources (see appendix 3) that contain information on mangrove area estimates close to 1970 (both before and after) for each country within the province. These estimates were then used to interpolate the mangrove area in 1970 in each country. By summing up these estimates, we calculated the total mangrove area in the province. We only considered the percentage of each country's total mangrove area located within the province and the estimated figures for 1970 should be considered only indicative (see appendix 3 for further details of the methods and limitations).

In contrast, to estimate the Sunda Shelf mangrove area from 1996 to 2020, we used the most recent version of Global Mangrove Watch Version 3 (GMW v3.0) spatial dataset. The mangrove area in the province (and in the corresponding countries) was corrected for both omission and commission errors, utilizing the equations in Bunting et al. (2022).

The Sunda Shelf –	2020*	1970*	Net area Change (Km²)	% Net Area Change	Rate of change (%/year)
Onen	12,350	18,916	-6,566.20	-34.7	-0.69%
* Details on the methods and references used to estimate the manarove area in 1970 are listed in anneadir 3					

Details on the methods and references used to estimate the mangrove area in 1970 are listed in appendix 3. Total mangrove area in 2020 is based on the Global Mangrove Watch Version 3 (GMW v3.0) dataset.

Results from the analysis of subcriterion A1 show that the Sunda Shelf province has lost approximately 34.7% of its mangrove area over the past 50 years (1970-2020). Indeed, five of the six countries in this province have lost more than 30% of their mangrove area (appendix 3). The Indonesian coast, which represents 67% of the Sunda Shelf province, has lost 37% of its mangrove area, while the range in area loss by country was 84% (Singapore) to 23% (Thailand). However, at the province level the GMW v3.0 dataset indicates that the rate of loss has declined since 2010.

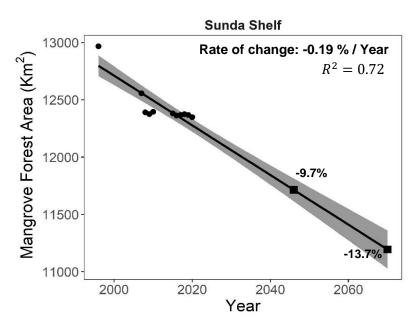


Figure 1. Sunda Shelf province mangrove extent decline projected to 2070. Circles represent the province mangrove area times series between 1996 and 2020. Area estimates are based on GMW v3.0 dataset and equations in Bunting *et al.* (2022). The solid line and shaded area are the linear regression and 95% confidence interval. Squares show Sunda Shelf province predicted mangrove area for 2046 and 2070.

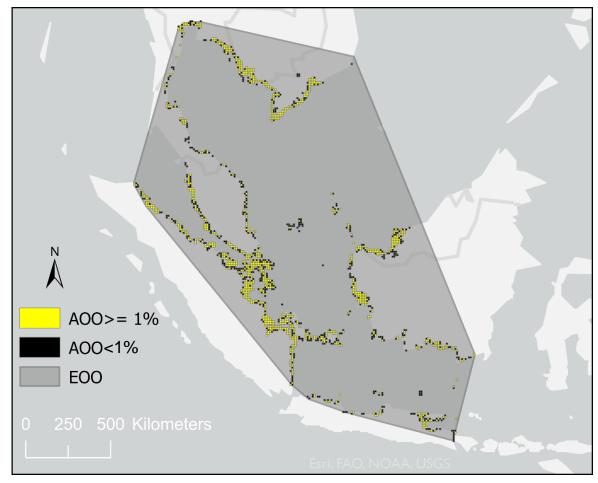
Given that the loss of 34.7% in mangrove area over the last 50 years is higher than 30%, but less than the 50% risk threshold, the Sunda Shelf mangrove ecosystem is assessed as **Vulnerable (VU)** under subcriterion

A1.

Subcriterion A2 assesses the change in ecosystem extent in any 50-year period, including from the present to the future: The Sunda Shelf province mangroves show a net area loss of  $\approx 5\%$  (1996-2020) based on Global Mangrove Watch time series (Bunting *et al.*, 2022). This value reflects the offset between areas gained (+0.12%/year) and lost (-0.32%/year). The largest decline in mangrove area occurred between 1996 and 2010; but since then there has been a deceleration in net area loss. Applying a linear regression to the area estimations between 1996 and 2020 we obtained a rate of change of -0.19 %/year (figure 1). Assuming this trend continues, it is predicted that the extent of mangroves in the Sunda Shelf province will decrease by -9.7% from 1996 to 2046; by -13.7% from 1996 to 2070; but only by -9.4% from 2020-2070. Given that these predicted changes in mangrove extent are much less than the 30% risk threshold, the ecosystem is assessed as **Least Concern** (**LC**) under subcriteria A2a and A2b.

Subcriterion A3 measures change in mangrove area since 1750. Unfortunately, there are no reliable data on the mangrove extent for the entire province during this period, and therefore the Sunda Shelf mangrove ecosystem is classified as **Data Deficient (DD)** for this subcriterion.

Overall, the ecosystem is assessed as Vulnerable (VU) under criterion A.



**Criterion B: Restricted Geographic Distribution** 

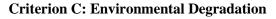
Figure 2. Sunda Shelf mangrove in 2020: Extent Of Occurrence (EOO) and Area Of Occupancy (AOO). Estimates based on 2020 GMW v3.0 spatial layer (Bunting *et al.*, 2022). The yellow 10 x 10 km grids are more than 1% covered by the ecosystem, and the black grids <1%.

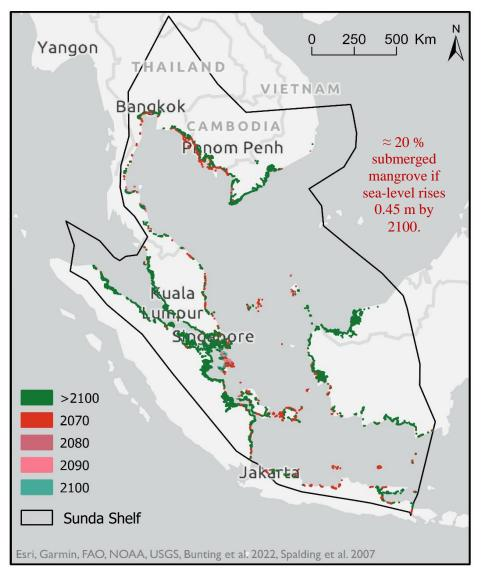
Criterion B measures the risk of collapse associated with restricted geographic distribution, based on standard metrics (Extent of Occurrence EOO, Area of Occupancy AOO, and Threat-defined locations).

Province	Extent of Occurrence EOO (Km <sup>2</sup> )	Area of Occupancy (AOO)	Criterion B
Sunda Shelf	2,892,610	1,095	LC

For 2020 the Sunda Shelf province AOO and EOO were measured as 1,095 grid cells 10 x 10 km and 2,892,610 km2 respectively (figure 2), based on the GMW v3.0 dataset. Considering the very high number of threat-defined-locations there is no evidence of plausible catastrophic threats leading to potential disappearance of mangroves across their extent.

As a result, the Sunda Shelf mangrove ecosystem is assessed as Least Concern (LC) under criterion B.





# Figure 3. Sunda Shelf mangrove forest predicted decade of submerge under IPCC RCP 6 scenario (0.45 m Global SLR by 2100), based on the model of Lovelock *et al.* (2015). Mangrove area based on 2020 GMW v3.0 spatial layer (Bunting *et al.*, 2022).

Criterion C measures the environmental degradation of abiotic variables necessary to support the ecosystem.

Subcriterion C1 measures environmental degradation over the past 50 years. There are no reliable data on mangrove degradation for the entire province to evaluate this subcriterion, and therefore the Sunda Shelf ecosystem is classified as Data Deficient (DD) for subcriterion C1.

Subcriterion C2 measures environmental degradation in the future or over any 50-year period including from the present: A model on the impact of sea-level rise (SLR) accounting for sediment supply and its effects on coastal submersion (Lovelock *et al.*, 2015) was applied to the Sunda Shelf mangrove area province (2020 spatial layer, GMW v3.0) to estimate the percentage of mangrove area that would be submerged over the next 50 years. The model assumes homogenous SLR across the province and does not account for mangrove landward migration.

Using this model and considering a plausible mid-high SLR scenario (IPCC RCP6, 0.45 m SLR by 2100)  $\approx$ 20% of the Sunda Shelf mangrove forest would be submerged by 2070 (figure 3). However, under a more extreme SLR scenario, 1.4 m SLR by 2100 (figure 4 in Lovelock *et al.* (2015)), the area projected to be submerged by 2070 exceeds the 30% extent of decline threshold. Considering the relative severity of this impact to be >80% because no mangrove recruitment can occur in a submerged system, and using the precautionary principle, the Sunda Shelf mangrove ecosystem is assessed as **Vulnerable (VU)** under subcriterion C2.

Subcriterion C3 measures change in abiotic variables since 1750. There is a lack of reliable historic data covering the entire province, and therefore the Sunda Shelf province is classified as **Data Deficient (DD)** for this subcriterion.

Overall, the Sunda Shelf mangrove ecosystem is assessed as Vulnerable (VU) under criterion C.

#### **Criterion D: Disruption of Biotic Processes or Interactions**

The global mangrove degradation map developed by Worthington and Spalding (2018) was used to assess the level of biotic degradation in the Sunda Shelf province. This map is based on degradation metrics calculated from vegetation indices (NDVI, EVI, SAVI, NDMI) using Landsat times series between  $\approx$ 2000 and 2017. These indices represent vegetation greenness and moisture condition.

Mangrove degradation was calculated at the pixel scale (30 m resolution), on areas intersecting with the 2017 mangrove extent map (GMW v2). Mangrove pixels were classified as degraded if two conditions were met: 1) at least 10 out of 12 degradation indices showed a decrease of more than 40% compared to the previous period, and 2) all twelve indices did not recover to within 20% of their pre-2000 value (detailed methods and data are available at: maps.oceanwealth.org/mangrove-restoration). The decay in vegetation indices has been used to identify mangrove degradation and abrupt changes, including mangrove die-back events, clear-cutting, fire damage, and logging; as well as to track mangrove regeneration (Lovelock *et al.*, 2017; Santana *et al.*, 2018; Murray *et al.*, 2020; Aljahdali *et al.*, 2021; Lee *et al.*, 2021). However, it is important to consider that changes observed in the vegetation indices can also be influenced by data artifacts (Akbar et al., 2020). Therefore, a relative severity level of more than 50%, but less than 80%, was assumed.

The results from this analysis show that over a period of 17 years (~2000-2017), 3.4% of the Sunda Shelf mangrove area has degraded, resulting in an average annual rate of degradation of 0.2%. Assuming that this

trend remains constant, 10% of the Sunda Shelf's mangrove area will be classified as degraded over the next 50-year period (2020-2070). Less than 50% of the ecosystem will meet the category thresholds for criterion D2. The ecosystem is therefore assessed as **Least Concern (LC)** under subcriterion D2b.

No data were found to assess the disruption of biotic processes and degradation over the past 50 years (subcriterion D1) or since 1750 (subcriterion D3). Thus, both subcriteria are classified as Data Deficient (DD). Overall, the Sunda Shelf mangrove ecosystem remains of **Least Concern (LC)** under criterion D.

### **Criterion E: Quantitative Risk**

No model was used to quantitatively assess the risk of ecosystem collapse for this ecosystem; hence criterion E was **Not Evaluated (NE)**.

# 5. Summary of the Assessment

CRITERION A. Reduction in	A1	A2	A3		
Geographic Distribution	Past 50 years VU	Future or Any 50y period	Historical (1750)		
	VU	LC	00		
B. Restricted Geo.	B1	B2	B3		
Distribution	Extent of Occurrence	Area of Occupancy	# Threat-defined Locations < 5?		
	LC	LC	No		
C. Environmental	C1	C2	С3		
Degradation	Past 50 years (1970)	Future or Any 50y period	Historical (1750)		
	` DD ´	VU	DD		
D. Disruption of	D1	D2	D3		
biotic processes	Past 50 years (1970)	Future or Any 50y period	Historical (1750)		
	DD	LC	DD		
E. Quantitative Risk analysis		NE			
OVERALL RISK CATEGORY	VU				
	= Least Concern <sup>.</sup> NE =	Not Evaluated VU= Vulnerable			

DD = Data Deficient; LC = Least Concern; NE = Not Evaluated, VU= Vulnerable.

Overall, the status of the Sunda Shelf mangrove ecosystem is assessed as Vulnerable (VU).

# 6. References

- Abdullah, M.T. (2009). Matang Mangroves: A Century of Sustainable Management. Malaysian Timber Council 15(3), 7-12.
- Aljahdali, M. O., Munawar, S., & Khan, W. R. (2021). Monitoring Mangrove Forest Degradation and Regeneration: Landsat Time Series Analysis of Moisture and Vegetation Indices at Rabigh Lagoon, Red Sea. *Forests*, 12(1), 52. https://doi.org/10.3390/f12010052
- Berry, A. J. (1972). The natural history of west Malaysian mangrove faunas. *Malayan Nature Journal*, 25, 135–162.

- Bunting, P., Rosenqvist, A., Hilarides, L., Lucas, R. M., Thomas, N., Tadono, T., Worthington, T. A., Spalding, M.D., Murray, N. J., & Rebelo, L.-M. (2022). Global Mangrove Extent Change 1996–2020: Global Mangrove Watch Version 3.0. *Remote Sensing*, 14(15), 3657. https://doi.org/10.3390/rs14153657
- Friess, D. A., & Webb, E. L. (2014). Variability in mangrove change estimates and implications for the assessment of ecosystem service provision: Variability in mangrove ecosystem loss. *Global Ecology and Biogeography*, 23(7), 715–725. https://doi.org/10.1111/geb.12140
- GBIF (2022): The Global Biodiversity Information Facility. *Species distribution records* [Data set]. https://www.gbif.org [September 2022].
- Hakim, W. L., Lee, S. K., & Lee, C.-W. (2021). Land Subsidence Monitoring in Semarang, Indonesia through Optimized Hot Spot Analysis based on Time-Series InSAR Processing. 2021 IEEE International Geoscience and Remote Sensing Symposium IGARSS, 3789–3792. https://doi.org/10.1109/IGARSS47720.2021.9554374
- IUCN (2012). Habitats classification scheme (3.1) [Classification Scheme].
- IUCN (2022). *The IUCN Red List of Threatened Species* (Version 2022-2) [Data set]. https://www.iucnredlist.org
- IUCN-CMP (2022). Unified Classification of Direct Threats (3.3) [Classification Scheme]. https://www.iucnredlist.org/resources/threat-classification-scheme.
- Keith, D. A., Ferrer-Paris, J. R., Nicholson, E., Bishop, M. J., Polidoro, B. A., Ramirez-Llodra, E., Tozer, M. G., Nel, J. L., Mac Nally, R., Gregr, E. J., Watermeyer, K. E., Essl, F., Faber-Langendoen, D., Franklin, J., Lehmann, C. E. R., Etter, A., Roux, D. J., Stark, J. S., Rowland, J. A., ... Kingsford, R. T. (2022). A function-based typology for Earth's ecosystems. *Nature*, *610*(7932), 513–518. https://doi.org/10.1038/s41586-022-05318-4
- Lee, C. K. F., Duncan, C., Nicholson, E., Fatoyinbo, T. E., Lagomasino, D., Thomas, N., Worthington, T. A., & Murray, N. J. (2021). Mapping the Extent of Mangrove Ecosystem Degradation by Integrating an Ecological Conceptual Model with Satellite Data. *Remote Sensing*, 13(11), 2047. https://doi.org/10.3390/rs13112047
- Lovelock, C. E., Cahoon, D. R., Friess, D. A., Guntenspergen, G. R., Krauss, K. W., Reef, R., Rogers, K., Saunders, M. L., Sidik, F., Swales, A., Saintilan, N., Thuyen, L. X., & Triet, T. (2015). The vulnerability of Indo-Pacific mangrove forests to sea-level rise. *Nature*, 526(7574), 559–563. https://doi.org/10.1038/nature15538
- Lovelock, C. E., Feller, I. C., Reef, R., Hickey, S., & Ball, M. C. (2017). Mangrove dieback during fluctuating sea levels. *Scientific Reports*, 7(1), 1680. https://doi.org/10.1038/s41598-017-01927-6
- Macintosh, D.J. (1984). Ecology and productivity of Malaysian mangrove crab populations (Decapoda: Brachyura). *Proceedings of the Asian Symposium on Mangrove Environmental Research and Management Held in Kuala Lumpur, Malasya*, 354–377.
- Marks, D., Miller, M. A., & Vassanadumrongdee, S. (2020). The geopolitical economy of Thailand's marine plastic pollution crisis. *Asia Pacific Viewpoint*, *61*(2), 266–282. https://doi.org/10.1111/apv.12255
- Murray, N. J., Keith, D. A., Tizard, R., Duncan, A., Htut, W. T., Oo, A. H., Ya, K. Z., & Grantham, M. (2020). *Threatened ecosystems of Myanmar: An IUCN Red List of Ecosystems Assessment. Version 1*. Wildlife Conservation Society. https://doi.org/10.19121/2019.Report.37457
- Murphy, D. H. (1990). The natural history of insect herbivory on mangrove trees in and near Singapore. *The Raffles Bulletin of Zoology*, *38*(2), 119–203.

- Nam, V. N., Sasmito, S. D., Murdiyarso, D., Purbopuspito, J., & MacKenzie, R. A. (2016). Carbon stocks in artificially and naturally regenerated mangrove ecosystems in the Mekong Delta. Wetlands Ecology and Management, 24(2), 231–244. https://doi.org/10.1007/s11273-015-9479-2
- Naohiro, M., Putth, S., & Keiyo, M. (2012). Mangrove Rehabilitation on Highly Eroded Coastal Shorelines at Samut Sakhon, Thailand. *International Journal of Ecology*, 2012, 1–11. https://doi.org/10.1155/2012/171876
- Polgar, G., & Jaafar, Z. (2018). *Endangered Forested Wetlands of Sundaland*. Springer International Publishing. https://doi.org/10.1007/978-3-319-52417-7
- Purbopuspito, J., Murdiyarso, D., Warren, M., Boone Kauffman, Haruni Krisnawati, Sartji Taberima, Solichin Manuri, & Sigit Sasmito. (2014). *Mangrove Soil Properties and their Carbon Pools among Large Islands* in Indonesia. https://doi.org/10.13140/RG.2.1.1489.6720
- Santana, N. (2018). Fire Recurrence and Normalized Difference Vegetation Index (NDVI) Dynamics in Brazilian Savanna. *Fire*, 2(1), 1. https://doi.org/10.3390/fire2010001
- Sasekumar, A. (1994). Meiofauna of a mangrove shore on the west coast of Peninsular Malaysia. *Raffles Bulletin of Zoology*, 42(4), 901:915.
- Spalding, M. D., Fox, H. E., Allen, G. R., Davidson, N., Ferdaña, Z. A., Finlayson, M., Halpern, B. S., Jorge, M. A., Lombana, A., Lourie, S. A., Martin, K. D., McManus, E., Molnar, J., Recchia, C. A., & Robertson, J. (2007). Marine Ecoregions of the World: A Bioregionalization of Coastal and Shelf Areas. *BioScience*, 57(7), 573–583. https://doi.org/10.1641/B570707
- Upakankaew, K., & Shrestha, R. P. (2018). Detection of Mangrove Forest Changes and Assessment of Carbon Stock and Economics Values in Samuth Songkram, Thailand Using Remote Sensing and GIS Techniques. http://scgi.gistda.or.th/wp-content/uploads/2018/02/SCGI2018-019.pdf
- Worthington, T.A., & Spalding, M.D. (2018). Mangrove Restoration Potential: A global map highlighting a critical opportunity. Apollo - University of Cambridge Repository. https://doi.org/10.17863/CAM.39153
- Worthington, T. A., Zu Ermgassen, P. S. E., Friess, D. A., Krauss, K. W., Lovelock, C. E., Thorley, J., Tingey, R., Woodroffe, C. D., Bunting, P., Cormier, N., Lagomasino, D., Lucas, R., Murray, N. J., Sutherland, W. J., & Spalding, M.D. (2020). A global biophysical typology of mangroves and its relevance for ecosystem structure and deforestation. *Scientific Reports*, *10*(1), 14652. https://doi.org/10.1038/s41598-020-71194-5

### Authors:

Macintosh, D.J., Suárez, E.L., Sidik, F., Pham, T.T., Polgar, G., Nightingale, M., & Valderrábano, M.

#### Acknowledgments

The development of the Sunda Shelf Mangrove Red List of Ecosystems was made possible through the collaboration and dedication of the Asia Mangrove Specialists group. Their valuable contributions throughout the development process have been integral to the accuracy and quality of the final product.

We extend our sincere gratitude and appreciation to the mangrove specialists who participated in seven virtual workshops and provided valuable inputs during the completion of this ecosystem description and evaluation of the Red List of Ecosystems criteria: Aldrie Amir, Toe Aung, Luzhen Chen, Nguyen Chu Hoi, I Wayan Eka Dharmawan, Daniel Friess, Dixon T. Gevaña, Sonjai Havanond, Pham Hong Tinh, Abu Naser Mohsin Hossain, Mohammed Hossain, Kyaw Thinn Latt, Calvin K. F. Lee, Win Maung, Meas Rithy, Severino G. Salmo III, and Thomas Worthington.

We would also like to thank the IUCN SSC Mangrove Specialist Group and the Global Mangrove Alliance Science Working group, for their support in the delineation of the level 4 mangrove units, that were the basis for this analysis. Special thanks to José Rafael Ferrer-Paris for his contribution to the production of the general ecosystem description template for the RLE mangrove assessments.

We also wish to acknowledge Thomas Worthington for kindly providing the spatial data on mangrove degradation; Catherine Lovelock and Ruth Reef for the data modelling the future vulnerability of mangroves to sea-level rise; as well as I Wayan Eka Dharmawan for generously providing us with some of the photographs included in this document.

Finally, we would like to thank the Keidanren Nature Conservation Fund (KNCF) for their financial support to carry out this project.

#### Peer revision:

PROVITA ONG

### Web portal:

http://iucnrle.org/

#### Disclaimer

The designation of geographical entities in this publication, and the presentation of the material, do not imply the expression of any opinion whatsoever on the part of IUCN concerning the legal status of any country, territory, or area, or of its authorities, or concerning the delimitation of its frontiers or boundaries.

The views expressed in this publication do not necessarily reflect those of IUCN or other participating organisations.

# 7. Appendices

# 1. List of Key Mangrove Species

List of plant species considered true mangroves according to Red List of Threatened Species (RLTS) spatial data (IUCN, 2022). We included species whose range maps intersected with the boundary of the marine provinces/ecoregions described in the distribution section.

Class	Order	Family	Scientific name	<b>RLTS</b> category
Liliopsida	Arecales	Arecaceae	Nypa fruticans	LC
Liliopsida	Arecales	Arecaceae	Phoenix paludosa	NT
Magnoliopsida	Ericales	Primulaceae	Aegiceras corniculatum	LC
Magnoliopsida	Ericales	Primulaceae	Aegiceras floridum	NT
Magnoliopsida	Fabales	Fabaceae	Cynometra iripa	LC
Magnoliopsida	Gentianales	Rubiaceae	Scyphiphora hydrophylacea	LC
Magnoliopsida	Lamiales	Acanthaceae	Acanthus ebracteatus	LC
Magnoliopsida	Lamiales	Acanthaceae	Acanthus ilicifolius	LC
Magnoliopsida	Lamiales	Acanthaceae	Acanthus volubilis	LC
Magnoliopsida	Lamiales	Acanthaceae	Avicennia alba	LC
Magnoliopsida	Lamiales	Acanthaceae	Avicennia marina	LC
Magnoliopsida	Lamiales	Acanthaceae	Avicennia officinalis	LC
Magnoliopsida	Lamiales	Acanthaceae	Avicennia rumphiana	VU
Magnoliopsida	Lamiales	Bignoniaceae	Dolichandrone spathacea	LC
Magnoliopsida	Malpighiales	Euphorbiaceae	Excoecaria agallocha	LC
Magnoliopsida	Malpighiales	Euphorbiaceae	Excoecaria indica	DD
Magnoliopsida	Malpighiales	Rhizophoraceae	Bruguiera cylindrica	LC
Magnoliopsida	Malpighiales	Rhizophoraceae	Bruguiera exaristata	LC
Magnoliopsida	Malpighiales	Rhizophoraceae	Bruguiera gymnorhiza	LC
Magnoliopsida	Malpighiales	Rhizophoraceae	Bruguiera hainesii	CR
Magnoliopsida	Malpighiales	Rhizophoraceae	Bruguiera parviflora	LC
Magnoliopsida	Malpighiales	Rhizophoraceae	Bruguiera sexangula	LC
Magnoliopsida	Malpighiales	Rhizophoraceae	Ceriops decandra	NT
Magnoliopsida	Malpighiales	Rhizophoraceae	Ceriops tagal	LC
Magnoliopsida	Malpighiales	Rhizophoraceae	Ceriops zippeliana	LC
Magnoliopsida	Malpighiales	Rhizophoraceae	Kandelia candel	LC
Magnoliopsida	Malpighiales	Rhizophoraceae	Kandelia obovata	LC
Magnoliopsida	Malvales	Malvaceae	Brownlowia argentata	DD
Magnoliopsida	Malvales	Malvaceae	Brownlowia tersa	NT
Magnoliopsida	Malvales	Malvaceae	Camptostemon schultzii	LC
Magnoliopsida	Malvales	Malvaceae	Heritiera fomes	EN
Magnoliopsida	Malvales	Malvaceae	Heritiera globosa	EN
Magnoliopsida	Malvales	Malvaceae	Heritiera littoralis	LC
Magnoliopsida	Myrtales	Combretaceae	Lumnitzera littorea	LC
Magnoliopsida	Myrtales	Combretaceae	Lumnitzera racemosa	LC
Magnoliopsida	Myrtales	Lythraceae	Pemphis acidula	LC
Magnoliopsida	Myrtales	Lythraceae	Sonneratia alba	LC
Magnoliopsida	Myrtales	Lythraceae	Sonneratia caseolaris	LC
Magnoliopsida	Myrtales	Lythraceae	Sonneratia griffithii	CR
Magnoliopsida	Myrtales	Lythraceae	Sonneratia ovata	NT
Magnoliopsida	Myrtales	Myrtaceae	Osbornia octodonta	LC
Magnoliopsida	Malpighiales	Rhizophoraceae	Rhizophora stylosa	LC

Class	Order	Family	Scientific name	<b>RLTS</b> category
Magnoliopsida	Sapindales	Meliaceae	Aglaia cucullata	DD
Magnoliopsida	Sapindales	Meliaceae	Xylocarpus granatum	LC
Magnoliopsida	Sapindales	Meliaceae	Xylocarpus moluccensis	LC
Polypodiopsida	Polypodiales	Pteridaceae	Acrostichum aureum	LC
Polypodiopsida	Polypodiales	Pteridaceae	Acrostichum speciosum	LC

# 2. List of Associated Species

List of taxa that are associated with mangrove habitats in the Red List of Threatened Species database (IUCN, 2022). We included only species with entries for Habitat 1.7: "Forest - Subtropical/Tropical Mangrove Vegetation Above High Tide Level" or Habitat 12.7 for "Marine Intertidal - Mangrove Submerged Roots", and with suitability recorded as "Suitable", with "Major Importance" recorded as "Yes", and any value of seasonality except "Passage". We further filtered species with spatial point records in GBIF (some species are excluded due to mismatch in taxonomic names or lack of georeferenced records). The common names are those shown in the RLTS, except common names in brackets, which are from other sources

Class	Order	Family	Scientific Name	RLTS category	Common name
Liliopsida	Asparagales	Orchidaceae	Paphiopedilum bullenianum	EN	Bullen's paphiopedilum
Magnoliopsida	Fabales	Fabaceae	Cynometra ramiflora	LC	
Actinopterygii	Albuliformes	Albulidae	Albula vulpes	NT	Bonefish
Actinopterygii	Anguilliformes	Muraenidae	Gymnothorax funebris	LC	Green moray
Actinopterygii	Anguilliformes	Muraenidae	Uropterygius concolor	LC	Brown moray eel
Actinopterygii	Atheriniformes	Phallostethidae	Phallostethus lehi	DD	
Actinopterygii	Atheriniformes	Phallostethidae	Phenacostethus posthon	LC	
Actinopterygii	Beloniformes	Zenarchopteridae	Zenarchopterus ectuntio	LC	
Actinopterygii	Beloniformes	Zenarchopteridae	Zenarchopterus gilli	LC	Shortnose river garfish
Actinopterygii	Clupeiformes	Clupeidae	Sardinella melanura	LC	Blacktip sardinella
Actinopterygii	Clupeiformes	Engraulidae	Encrasicholina punctifer	LC	Buccaneer anchovy
Actinopterygii	Clupeiformes	Engraulidae	Setipinna breviceps	LC	[Shorthead hairfin anchovy]
Actinopterygii	Clupeiformes	Engraulidae	Stolephorus andhraensis	LC	Andhra anchovy
Actinopterygii	Clupeiformes	Engraulidae	Thryssa kammalensis	DD	[Kammal thrysa]
Actinopterygii	Cypriniformes	Cobitidae	Pangio kuhlii	LC	[Coolie loach]
Actinopterygii	Elopiformes	Elopidae	Elops hawaiensis	DD	Giant herring
Actinopterygii	Gobiiformes	Eleotridae	Butis amboinensis	LC	Ambon gudgeon
Actinopterygii	Gobiiformes	Eleotridae	Butis gymnopomus	LC	Striped crazy fish
Actinopterygii	Gobiiformes	Gobiidae	Amblygobius stethophthalmus	LC	Freckled goby
Actinopterygii	Gobiiformes	Gobiidae	Cryptocentrus leptocephalus	LC	Pink-speckled Shrimpgoby
Actinopterygii	Gobiiformes	Gobiidae	Exyrias puntang	LC	Puntang goby

Class	Order	Family	Scientific Name	RLTS category	Common name
Actinopterygii	Gobiiformes	Gobiidae	Glossogobius circumspectus	LC	Circumspect goby
Actinopterygii	Gobiiformes	Gobiidae	Gnatholepis ophthalmotaenia	LC	
Actinopterygii	Gobiiformes	Gobiidae	Gobiopterus brachypterus	DD	
Actinopterygii	Gobiiformes	Gobiidae	Mangarinus waterousi	DD	Uchiwahaze
Actinopterygii	Gobiiformes	Gobiidae	Parachaeturichthys polynema	LC	Lancet-tail Goby
Actinopterygii	Gobiiformes	Gobiidae	Paratrypauchen microcephalus	LC	Comb goby
Actinopterygii	Gobiiformes	Gobiidae	Periophthalmodon septemradiatus	LC	
Actinopterygii	Gobiiformes	Gobiidae	Pseudogobius poicilosoma	LC	Northern fatnose goby
Actinopterygii	Gobiiformes	Gobiidae	Redigobius balteatus	LC	Girdled goby
Actinopterygii	Gobiiformes	Gobiidae	Taenioides buchanani	DD	Burmese gobyeel
Actinopterygii	Gobiiformes	Gobiidae	Taenioides cirratus	DD	Whiskered eel goby
Actinopterygii	Gobiiformes	Gobiidae	Trypauchenopsis intermedia	LC	Bearded eel goby
Actinopterygii	Gobiiformes	Gobiidae	Mahidolia mystacina	LC	Flagfin prawn goby
Actinopterygii	Perciformes	Ambassidae	Ambassis macracanthus	DD	Estuarine glass perchlet
Actinopterygii	Perciformes	Apogonidae	Yarica hyalosoma	LC	Mangrove cardinalfish
Actinopterygii	Perciformes	Blenniidae	Omobranchus ferox	LC	Gossamer blenny
Actinopterygii	Perciformes	Blenniidae	Omox biporos	LC	Omox blenny
Actinopterygii	Perciformes	Carangidae	Atule mate	LC	Yellowtail scad
Actinopterygii	Gobiiformes	Eleotridae	Oxyeleotris urophthalmus	DD	
Actinopterygii	Perciformes	Ephippidae	Platax orbicularis	LC	Orbiculate batfish
Actinopterygii	Perciformes	Gerreidae	Gerres erythrourus	LC	Deep-bodied Mojarra
Actinopterygii	Perciformes	Haemulidae	Diagramma labiosum	LC	Painted sweetlips
Actinopterygii	Perciformes	Haemulidae	Plectorhinchus gibbosus	LC	Brown sweetlips
Actinopterygii	Perciformes	Haemulidae	Plectorhinchus pictus	LC	Trout sweetlips
Actinopterygii	Perciformes	Leiognathidae	Leiognathus equulus	LC	Common ponyfish
Actinopterygii	Perciformes	Lethrinidae	Lethrinus harak	LC	Thumbprint emperor
Actinopterygii	Perciformes	Lethrinidae	Lethrinus nebulosus	LC	Spangled emperor
Actinopterygii	Perciformes	Lethrinidae	Lethrinus ornatus	LC	Ornate emperor
Actinopterygii	Perciformes	Lethrinidae	Lethrinus semicinctus	LC	Black-spot emperor
Actinopterygii	Perciformes	Lutjanidae	Lutjanus fulviflamma	LC	Dory snapper
Actinopterygii	Perciformes	Lutjanidae	Lutjanus fulvus	LC	Blacktail snapper
Actinopterygii	Perciformes	Microdesmidae	Parioglossus formosus	LC	[Beautiful hover goby]
Actinopterygii	Perciformes	Sciaenidae	Aspericorvina jubata	LC	Prickly croaker
Actinopterygii	Perciformes	Sciaenidae	Johnius australis	LC	Bottlenose jewfish
Actinopterygii	Perciformes	Sciaenidae	Johnius carouna	LC	Caroun croaker

Class	Order	Family	Scientific Name	RLTS category	Common name
Actinopterygii	Perciformes	Sciaenidae	Johnius latifrons	DD	[Broad-head croaker]
Actinopterygii	Perciformes	Sciaenidae	Panna microdon	LC	Panna croaker
Actinopterygii	Perciformes	Siganidae	Siganus guttatus	LC	Golden rabbitfish
Actinopterygii	Perciformes	Siganidae	Siganus lineatus	LC	Lined rabbitfish
Actinopterygii	Perciformes	Siganidae	Siganus vermiculatus	LC	Vermiculated spinefoot
Actinopterygii	Perciformes	Toxotidae	Toxotes jaculatrix	LC	Banded archerfish
Actinopterygii	Scorpaeniformes	Platycephalidae	Cymbacephalus beauforti	LC	Crocodile fish
Actinopterygii	Tetraodontiformes	Tetraodontidae	Arothron reticularis	LC	Reticulated pufferfish
Aves	Ciconiiformes	Ciconiidae	Leptoptilos javanicus	VU	Lesser adjutant
Aves	Ciconiiformes	Ciconiidae	Mycteria cinerea	EN	Milky stork
Aves	Columbiformes	Columbidae	Columba argentina	CR	Silvery pigeon
Aves	Columbiformes	Columbidae	Ducula badia	LC	Mountain imperial-pigeon
Aves	Coraciiformes	Alcedinidae	Halcyon coromanda	LC	Ruddy kingfisher
Aves	Coraciiformes	Alcedinidae	Halcyon pileata	LC	Black-capped kingfisher
Aves	Coraciiformes	Alcedinidae	Pelargopsis amauroptera	NT	Brown-winged kingfisher
Aves	Coraciiformes	Alcedinidae	Todiramphus chloris	LC	Collared kingfisher
Aves	Cuculiformes	Cuculidae	Centropus nigrorufus	VU	Javan coucal
Aves	Cuculiformes	Cuculidae	Phaenicophaeus sumatranus	NT	Chestnut-bellied malkoha
Aves	Passeriformes	Acanthizidae	Gerygone sulphurea	LC	Golden-bellied gerygone
Aves	Passeriformes	Aegithinidae	Aegithina tiphia	LC	Common iora
Aves	Passeriformes	Cisticolidae	Orthotomus ruficeps	LC	Ashy tailorbird
Aves	Passeriformes	Cisticolidae	Prinia familiaris	NT	Bar-winged prinia
Aves	Passeriformes	Meliphagidae	Lichmera indistincta	LC	Brown honeyeater
Aves	Passeriformes	Muscicapidae	Cyornis rufigastra	LC	Mangrove blue-flycatcher
Aves	Passeriformes	Pachycephalidae	Pachycephala cinerea	LC	Mangrove whistler
Aves	Passeriformes	Pachycephalidae	Pachycephala phaionota	LC	Island whistler
Aves	Passeriformes	Pittidae	Pitta megarhyncha	NT	Mangrove pitta
Aves	Passeriformes	Sturnidae	Aplonis mysolensis	LC	Moluccan starling
Aves	Passeriformes	Zosteropidae	Zosterops flavus	EN	Javan white-eye
Aves	Piciformes	Picidae	Picus viridanus	LC	Streak-breasted woodpecker
Aves	Suliformes	Anhingidae	Anhinga melanogaster	NT	Oriental darter
Chondrichthyes	Myliobatiformes	Dasyatidae	Himantura leoparda	VU	Leopard whipray
Chondrichthyes	Myliobatiformes	Dasyatidae	Maculabatis macrura	EN	Sharpnose whipray
Chondrichthyes	Myliobatiformes	Dasyatidae	Pastinachus gracilicaudus	EN	Narrow cowtail ray
Chondrichthyes	Myliobatiformes	Dasyatidae	Pateobatis bleekeri	EN	Bleeker's whipray
Chondrichthyes	Rhinopristiformes	Pristidae	Pristis pectinata	CR	Smalltooth sawfish
Chondrichthyes	Rhinopristiformes	Pristidae	Pristis pristis	CR	Largetooth sawfish
Gastropoda	Cycloneritida	Neritidae	Neritodryas subsulcata	DD	Weakly cut nerite

Class	Order	Family	Scientific Name	RLTS category	Common name
Gastropoda	Ellobiida	Ellobiidae	Ellobium aurisjudae	LC	Judas ear cassidula
Gastropoda	Littorinimorpha	Littorinidae	Littoraria undulata	LC	[Robust shell]
Gastropoda	Neogastropoda	Conidae	Conus frigidus	LC	Frigid cone
Gastropoda	Neogastropoda	Conidae	Conus furvus	LC	[Dark cone]
Gastropoda	Neogastropoda	Conidae	Conus insculptus	LC	[Engraved cone]
Gastropoda	Neogastropoda	Conidae	Conus varius	LC	[Freckled cone]
Insecta	Odonata	Libellulidae	Pornothemis starrei	NT	[Mangrove marshal]
Mammalia	Carnivora	Felidae	Panthera pardus ssp. delacouri	CR	Indochinese leopard
Mammalia	Cetartiodactyla	Phocoenidae	Neophocaena phocaenoides	VU	Indo-Pacific finless porpoise
Mammalia	Primates	Tarsiidae	Tarsius tarsier	VU	Spectral tarsier
Reptilia	Squamata	Elapidae	Bungarus fasciatus	LC	Banded krait
Reptilia	Squamata	Pythonidae	Python bivittatus	VU	Burmese python
Reptilia	Squamata	Viperidae	Trimeresurus purpureomaculatus	LC	Mangrove pit viper

### 3. National Estimates for Subcriterion A1

To estimate the Sunda Shelf mangrove ecosystem extent in 1970, we gathered reliable information on the mangrove area for each country within the province around this period (Table b). We then estimated the mangrove area in 1970 for each country, assuming a linear relationship between mangrove extent and time. Finally, we summed up the country estimates to determine the total mangrove area in the Sunda Shelf province. We assumed that the percentage of mangrove extent by country within the province remained constant over time, as the percentages did not change between 1996 and 2020 (GMW v3.0 dataset). Using mangrove area estimates from different sources can lead to uncertainty (Friess and Webb, 2014); however, there were no regional statistics or global studies available for this time period. Thus, the estimates for 1970 should be considered only indicative.

Table a. Estimated mangrove area by country in 1970 and 2020. Estimates for 2020 mangrove area are based on the Global Mangrove Watch Version 3 (GMW v3.0) dataset. The references used to calculate mangrove area for each country in 1970 are listed below in Table b.

	Year	Country Total 2020*	Within Province 2020*	Country Total 1970**	Within Province 1970**
Cambodia		647	627	958	958
Indonesia		7,546	7,174	46,608	11,321
Malaysia		2,289	2,210	7,357	3,100
Singapore		8	7	46	46
Thailand		842	790	3,267	1,021
Viet Nam		1,636	1,541	2,99	2,470
The Sunda Sh	nelf		12,350		18,916

Table b. List of selected studies considered to have reliable information on mangrove area for the period around1970 in each country of the Sunda Shelf province.

Country	Year	Mangrove Area (Ha)	Reference
Cambodia	1950	100,700	BIMS (1997). Biodiversity Information Management System. Indo- Malayan Realm Study Final report.
Cambodia	1975	94,600	The Mekong Secretariat, UNDP, FAO (1994). Cambodia Land Cover Atlas. Cambodia Land Cover Atlas. 1985/87 - 1992/1993. Remote sensing & Mapping unit, Mekong Secretariat, UNDP, FAO, Cambodia. 124 pp.
Indonesia	1982	4,251,011	FAO (2002). FAO's database on mangrove area estimates, by M.L. Wilkie, M.L., Fortuna, S., & Souksavat, O. Forest Resources Assessment Working Paper No. 62. Rome.
Malaysia	1975	688,634	FAO (1982). <i>Management and utilization of mangroves in Asia and the Pacific</i> . FAO environment paper 3. 160 pp.
Malaysia	1977	655,572	De la Cruz, A.A. (1984). A realistic approach to the use and management of mangrove areas in Southeast Asia. <i>In:</i> Teas, H.J., ed. (1984). <i>Physiology and management of mangroves</i> . Dr. W. Junk Publishers, The Hague. The Netherlands.
Malaysia	1978	637,739	Ong, J.E. (1978). <i>Mangroves in Malaysia</i> . Cited by Snedaker, S.C. (1984): The mangroves of Asia and Oceania: status and research planning. In: Proceedings of the Asian Mangrove Symposium. Soepadmo, E., Rao, A.N., & Macintosh, D.J. (eds.) 24-29 August 1980, Kuala Lumpur, Malaysia. pp. 5-15.
Malaysia	1979	652,219	Sasekumar, A. (1980). <i>Status report on impact of pollution on mangrove ecosystems and related research programmes in Malaysia</i> . Country paper presented during the 12 <sup>th</sup> annual seminar/convention. Federation of Institutions for Marine and Freshwater Sciences.
Singapore	1978	3,210	Ministry of Culture (1978). Singapore – Singapore facts and figures, 1978.
Singapore	1983	1,800	Saenger, P., Hegerl, E.J., & Davie, J.D.S. (1983). Global status of mangrove ecosystems. Commission on Ecology Papers No.3. IUCN. Gland, Switzerland. 88 pp.
Singapore	1987	1,570	Thang, H. C. (1991). ASEAN Forest Resource Database Country Report Singapore.
Thailand	1973	312,732	Vibulsresth, S., Ketruangrote, C., & Sriplung, N. (1976). Distribution of mangrove forest as revealed by earth resources technology satellite (ERTS-1) imagery. Paper presented at the Seminar/Workshop on Mangrove Ecology, 10-15 January 1976, Phuket, Thailand
Thailand	1960	372,448	Royal Forestry Department, Land Development Department and National Research Institute (1995). The Ninth National Seminar on Mangrove Ecology, Natural Research Council of Thailand. Royal Forestry Department, Land Development Department and National Research Institute.
Thailand	1961	368,100	Sukwong <i>et al.</i> , (1976). <i>Status Report on the floristic and forestry aspects of mangrove in Thailand</i> . Paper presented at the Seminar /Workshop on Mangrove Ecology, 10-15 January 1976, Phuket, Thailand. 8pp.
Viet Nam	1971	295,877	FAO, UNEP (1981). Tropical Forest Resources Assessment Project, Forest Resources of Tropical Asia FAO, UNEP, 475 pp.
Viet Nam	1965	320,000	Granich, S., Kelly, M., & Ninh, N.H. (1993). Global Warming and Viet Nam. A briefing document. University of East Anglia, Norwich, UK, International Institute for Environment and Development, London, UK, Centre for Environment Research Education and Development, Hanoi, Viet Nam. http://www.cru.uea.ac.uk/tiempo/floor0/briefing/ 24ietnam/index.htm#section2
For all countries			FAO (2003). Status and trends in mangrove area extent worldwide. By Wilkie, M.L., & Fortuna, S. Forest Resources Assessment Working Paper No. 63. Forest Resources Division.