- 1 TITLE
- 2 The European Turtle Dove in the ecotone between woodland and farmland: multi-scale
- 3 habitat associations and implications for the design of management interventions
- 4
- 5 RUNNING TITLE
- 6 Turtle Dove habitat associations review
- 7
- 8 AUTHORS
- 9 Carles Carboneras^{1,2*}, Lara Moreno-Zarate¹, Beatriz Arroyo¹
- 10
- 11 AUTHORS' AFFILIATIONS
- 12 1 Instituto de Investigación en Recursos Cinegéticos (IREC) (CSIC-UCLM-JCCM), Ciudad
- 13 Real, Spain
- 14 2 RSPB Centre for Conservation Science, Sandy, United Kingdom
- 15 * corresponding author: carles.carboneras@rspb.org.uk
- 16

17 ACKNOWLEDGEMENTS

18 We are indebted to Susana Dias and to Carolina Ruiz for helping locate some difficult-to-find

19 references, and to Alexandre Czajkowski from OMPO, Migratory Birds of the Western

20 Palearctic, for his assistance with publications in eastern Europe including Russia. We are

also grateful to Sergi Herrando, Verena Keller and the European Bird Census Council for

22 kindly allowing us to use the detailed outputs of the turtle dove distribution model prepared

23 for the second European Breeding Bird Atlas EBBA2. This work was funded by the European

24 Commission through contract ENV.D.3/SER /2019/0021 "Development of a population

25 model and adaptive harvest mechanism for Turtle Dove (*Streptopelia turtur*)".

- 27 The European Turtle Dove in the ecotone between woodland and farmland: multi-scale
- 28 habitat associations and implications for the design of management interventions
- 29
- 30

31 Abstract

The European Turtle Dove (turtle dove) is a globally threatened species that is undergoing a 32 sustained and generalised decline across its breeding range, with habitat deterioration and 33 loss suggested as the main driver. Here, we review the scientific literature on habitat 34 35 associations across the European breeding range, in relation to turtle dove distribution, breeding numbers, nesting substrates and food and foraging habitats, to identify optimal 36 habitat management measures. Large-scale (national) distribution seemed to depend on the 37 38 availability, but not dominance, of forest; abundance at the landscape scale was generally higher in woodland than on farmland, highlighting the importance of forest habitats for the 39 40 species. However, abundance in woodland increased with additional structural diversity and 41 proximity to farmland, and abundance on farmland increased with greater availability of 42 non-farmland features (including forest patches, shrubs, hedges), indicating a preference in 43 this species for a mixture of habitats. Nesting occurred most frequently on trees 44 (secondarily on bushes) but we found geographical differences in the type of nesting substrate, with thorny bushes (or trees with lianas) being used more frequently in the north, 45 46 and open canopy trees (including ever-green oaks and olive trees) in the south. Turtle doves used a wide spectrum of food items with a predominance of wild seeds, particularly of 47 48 early-flowering plants, but we could not identify a single plant species whose abundance determined turtle dove numbers. In several parts of the distribution range, a shift from wild 49 50 to cultivated seeds occurred as the season progressed. However, various results indicate 51 that interventions to improve food availability should favour the provision of wild seeds 52 rather than of crop seeds. Our review indicates that the most efficient habitat management 53 interventions depend on the dominant landscape (farmland or woodland) and that, overall, 54 interventions should seek to augment the heterogeneity of the landscape by increasing the 55 mixing of farmland and woodland. Forestry and agricultural policies should be combined to 56 provide the right conditions for species that favour the ecotone between woodland and 57 farmland, like the turtle dove.

- 58
- 59
- 60 Keywords: Streptopelia turtur, European Turtle-dove, migratory species, migrant,
- 61 conservation, vulnerable, threatened, Species Action Plan
- 62

63 INTRODUCTION

- 64 The globally threatened European Turtle Dove (Streptopelia turtur; hereafter, turtle dove) is
- one of Europe's most rapidly declining species and a priority for conservation. In 2015, it
- 66 was uplisted to the IUCN Vulnerable category, following a >30% population loss in 3
- 67 generations (BirdLife International 2015). The first EU management plan on the species
- 68 (Boutin & Lutz 2007) failed to achieve its conservation objectives. Following that, an
- 69 International Single Species Action Plan (SAP) (Fisher *et al.* 2018) was adopted to tackle the
- 70 main identified threats: habitat loss and deterioration on the breeding and wintering
- 71 grounds, illegal killing and unsustainable hunting during migration. The top conservation
- objective of the turtle dove SAP was to maintain and increase good quality habitats on the
- breeding grounds, with available and accessible water and food. Recognising further that
- 74 current knowledge may be biased towards a small part of its distribution, an additional
- objective of the turtle dove SAP was to improve knowledge of habitat selection and dietary
 needs on the breeding grounds across its wide range. An improved understanding of the
- 77 relationships between habitat and occurrence, numbers and nesting preferences would
- 78 allow designing better management.
- Although frequently portrayed as a farmland specialist (Dunn *et al.* 2018, PECBMS 2020), a
 wealth of published work indicates that the turtle dove occupies a wider range of habitats
- 81 during the breeding season, generally at low altitude (mostly below ca. 1000 m a.s.l.) and
- 82 often combining open ground (arable or grassland) with hedges, trees or small woods
- 83 (Kotov 1974, Peiró 1990, Dias & Fontoura 1996, Mason & Macdonald 2000, Browne et al.
- 84 2004, Browne & Aebischer 2005). Dominant extensive woodland as well as heath are
- 85 apparently avoided at least in some areas (Bijlsma 1985, Gutiérrez 2001) but young
- 86 plantations and managed woodlands, felled or coppiced, may hold high densities of
- breeding turtle doves (Kraus et al. 1972, Bijlsma 1985, Genard 1989, Gaitzenauer 1990,
- 88 Browne *et al.* 2004, Fuller *et al.* 2004). The species has also been described as favouring
- 89 disturbed conditions and typically not being found in climax plant communities. Thus, at a
- 90 time when the species was abundant in the UK, the ecotone where deciduous woodland
- 91 gives way to open grassland was described as its preferred habitat (Murton 1968).
- 92 The European Turtle-dove occupies a very large breeding range; for comparison, it is
- 93 equivalent to 32-65 times the size of France, western Europe's largest country (Newton
- 94 1995, BirdLife International 2021). In this massive area, turtle doves must necessarily
- 95 associate with multiple habitats and diverse landscapes. Our aim was to determine whether
- habitat associations in this species are general or context-specific because this may have
 implications on whether recommendations for habitat management deduced from one
- 98 particular area could be applicable elsewhere.
- 99 We reviewed the literature on turtle dove habitat associations across its European
- distribution at several spatial scales, from the breeding range (continental scale) to the
- 101 individual nesting tree. We explored the relationship of habitat with large-scale distribution
- 102 and of landscape characteristics with variations in density, and we examined studies of

- nesting and foraging habitats. As there was relatively little information on the latter, we also
- 104 reviewed information on diet as a surrogate for habitats that would be suitable for foraging.
- 105 We discuss our results in terms of habitat management for the species, and in terms of
- 106 ecological requirements across some parts of the species' vast range.
- 107

108 METHODS

- 109 We started by searching all the literature referenced in the two action plans (Boutin & Lutz
- 110 2007, Fisher *et al.* 2018) and the seven PhD theses (Rocha 1999, Browne 2002, Dias 2016,
- 111 Gutiérrez-Galán 2017, Marx 2018, Bermúdez 2020, Moreno Zárate 2021) known to us that
- focused on the turtle dove's European breeding grounds. In addition, we reviewed all the
- 113 papers cited in those works as well as all the recent literature on the species, through
- searches on the Web of Science (apps.webofknowledge.com), Google Scholar
- 115 (scholar.google.com) and Connected Papers (www.connectedpapers.com) websites using
- the keywords "Streptopelia turtur" and "turtle dove", alone and in combination with
- 117 "habitat", "farmland", "woodland" and "diet".
- 118 We restricted our analyses to the European breeding grounds, for two reasons. One was
- 119 that the European part of the distribution is occupied by a single subspecies, *turtur*,
- 120 taxonomically different to the three forms breeding in North Africa and Asia (Baptista *et al.*
- 121 2020). The second reason was that our objective was not to describe the habits of the
- 122 species at large but to provide a synthesis of evidence to help improve habitat management
- 123 on the breeding grounds, to complement the propositions of the SAP, and we were
- 124 interested in proposing habitat management measures that are applicable within this range
- as part of the SAP. Like it, we focussed especially on the populations of *turtur* that have
- suffered, or risk undergoing, the heaviest declines. We however compared our findings with
- 127 information from other areas (e.g., North Africa) when appropriate.
- 128 For plant species described as being consumed by turtle doves, we assessed whether they
- 129 were annual, biennial or perennial according to information in World Flora Online
- 130 (www.worldfloraonline.org), Encyclopedia of Life (www.eol.org) and Flora Ibérica
- 131 (www.floraiberica.es). For studies made in the Iberian Peninsula, we also assessed flowering
- 132 phenology from Flora-On www.flora-on.pt. We restricted that assessment to Iberia because
- 133 the onset of spring progresses markedly from SW to NE throughout Europe (Menzel *et al.*
- 134 2005) and the Portuguese dataset was the only one available with complete phenological
- 135 information including the very early part of the season.
- 136

137 **RESULTS**

138 Turtle dove large-scale distribution

- 139 On a broad continental scale, the distribution of turtle doves appeared mostly associated to
- 140 lower latitudes and warmer temperatures. The results of the distribution model for the

- second European Breeding Bird Atlas, EBBA2 (Keller *et al.* 2020), showed that latitude had
- 142 the single heaviest weight (32.5%) in predicting the probability of occurrence (PO) and that
- 143 PO decreased sharply north of the 48° N line. Several additional variables related to
- temperature had a combined weight of 42% (Supporting Online Information table S1). Of
- 145 these, the most important climatic variables were the mean temperature during the entire
- breeding season, with a weight of 24%, and the mean annual temperature, with 5.5%. The
- 147 European breeding distribution pattern thus fits with that of a thermophilic species linked to
- sustained warm temperatures over prolonged periods, confirming earlier studies at national
- 149 level in Germany and the UK (Norris 1960, Kraus *et al.* 1972). Overall, >85% of PO in EBBA2
- came from abiotic factors (geographic, climatic, human density, soil type), while factors
 associated to habitat contributed less than 15% to the model. On a continental scale, the
- 152 only land cover variable with any significant effect in predicting turtle dove PO was rainfed
- 153 (= non-irrigated) cropland (weight: 6%), with a positive relationship (Keller *et al.* 2020).
- 154 At a lower (national) scale, abiotic variables also seemed to be more important than land
- use to explain distribution in Germany (Marx & Quillfeldt 2018), mainly mild minimum
- temperatures in January (which might be linked to food availability during the early
- 157 breeding season) and lower precipitation during the warmest quarter (which might relate to
- nestling survival), although models also suggested a quadratic relationship with forest cover,
- i.e., positive effects on PO when canopy closure was >40% but negative when it was >60%.
- 160 In contrast, habitat characteristics seemed to be a much stronger determinant of
- 161 distribution in Spain than topo-climatic factors. A study on turtle dove distribution at
- 162 national scale (Moreno-Zarate *et al.* 2020) showed that turtle dove occurrence was
- 163 positively but quadratically related to the availability of coniferous forests, sclerophyllous
- vegetation, olive groves and orchards, areas of complex cultivation patterns and mosaics of
- 165 farmland and natural vegetation, and the dominance of any of those vegetation types led to
- 166 a decrease in PO.
- 167

168 Relationships between habitat and breeding numbers at the landscape scale

- 169 We found 32 studies, summarised in Tables 1a and 1b, that compared turtle dove
- abundance or other related variables across different habitats in European landscapes: one
- third from the UK, another third from Spain, and the rest from several different countries.
- 172 In most areas, abundance was generally higher in woodland than on farmland; the only
- exceptions came from one study in the UK and two studies in Spain (Table 1b). However, the
- 174 two studies in Spain compared densities across very disjunct areas (Table 1a), so their
- 175 results may be influenced by spatial variation in abundance for reasons unrelated to habitat
- 176 (e.g., if the proportion of woodland is higher in study areas of higher altitude). Where
- assessed (one study each in Spain, Italy, Portugal and Bulgaria), riparian forests also showed
- 178 high average densities compared to other habitats (Table 1a).

- 179 In forest habitats, several features were associated with high turtle dove densities (Table
- 180 1b), including increased structure diversity; open canopy and thin tree cover; forest
- 181 clearings with grassy undergrowth; forest stands of intermediate age/size; and proximity to182 farmland.
- On farmland, higher abundance in the UK, France, Italy, Austria and northern Spain was associated to the availability of hedgerows, windbreaks and woodland edges (Table 1b); in Mediterranean environments of the Iberian Peninsula, higher abundance was found in areas with high availability of tree crops. The presence of patches of natural vegetation (scrub, natural woodland, or fallow) and of water bodies also appeared to have positive effects for
- 188 turtle doves on farmland.
- 189 Some of the 32 studies provided a sufficiently detailed description of the study sites, or it
- 190 was possible to infer their characteristics from those of the general area, to allow a deeper
- 191 understanding of the relationship between breeding numbers and habitat structure; they
- are summarised in Table 2. Assessment of those studies showed that in landscapes
- dominated by semi-natural habitats (i.e., where the unmanaged or non-farmland
- 194 components within the farmland landscape occupied the biggest portion), turtle doves
- appeared to be more abundant in broadleaved or Mediterranean mixed woodland with an
- 196 open canopy and a herbaceous understorey. Most often, grassy understoreys in those areas
- 197 were associated with grazing or browsing herbivores.
- 198 In semi-transformed landscapes, where farmland mixed with unmanaged forested areas at
- the landscape level, the combination of trees and open spaces associated with higher
- 200 breeding densities was more varied, although turtle doves also consistently associated with
- 201 open canopy cover and an herbaceous understorey. Densities in broadleaved or mixed
- 202 woodland were generally higher than in tree crops and conifers and, in turn, those held
- higher numbers than more open spaces such as arable land or grassland. Riparian forests
- also had high densities (although not necessarily the highest) in this type of landscape. The
 association with herbivory for maintaining the herbaceous understory was weaker (Table 2).
- 206 Where the farmland component of the landscape clearly dominated and wooded /
- 207 unmanaged elements were small or isolated, turtle doves appeared to prefer wild or
- 208 planted broadleaved and mixed stands, even if occurring in dense formations with closed
- 209 canopy and a woody understorey (Table 2). More open habitats, such as residential areas,
- 210 pasture and arable, had relatively lower nesting densities, and shrubs and hedgerows were
- commonly mentioned for breeding but not necessarily as the species' first choice.
- 212 Several of the above-mentioned studies also highlighted the positive effect of unpaved
- tracks on breeding densities (Mason & Macdonald 2000, Bermúdez 2020, Vreugdenhil-
- Rowlands 2020). This may be related to the association of tracks with ruderal plants (see
- also below) and the fact that seeds may be more easily accessible in the bare areas of
- tracks, or else to the fact that tracks increase landscape heterogeneity.

217 Most of the studies reviewed (Tables 1a, 1b and 2) were correlational; however, a few 218 studies were quasi-experimental, showing before-after relationships. In Catalonia (Spain), a 219 forest management experiment linked to wildfire prevention showed that turtle doves 220 responded positively to undergrowth clearing; their numbers increased following the 221 removal of the understorey and the thinning of trees (Camprodon & Brotons 2006). In Kent 222 (UK), after the coppicing of a plot of Sweet Chestnut Castanea silva forest, numbers of turtle dove gradually increased and peaked when the forest was 14 years, by which time the 223 canopy had closed, the field layer had disappeared, and the ground was bare (Fuller & 224 Moreton 1987). A rewilding experiment in the UK saw territories increase from 0 to 16 225 following the restoration of intensive farmland to its natural uncultivated state and the 226 introduction of herbivores. The rootling action of pigs was shown to favour annual ruderal 227 plants, although the direct effect on turtle doves was not demonstrated (Tree 2018, Klee 228 2019). Finally, also in the UK, the deployment of agri-environment schemes aiming to 229 provide seed-rich habitats for turtle doves resulted in a slower temporal decline in the 230 abundance of breeding males on intervention sites, reflecting enhanced habitat suitability 231 232 for territory settlement (Dunn et al. 2021).

233

234 Nesting substrates

- 235 We found 18 studies containing information on the relative frequency of nest substrates
- used on the European breeding grounds, totalling more than 1600 nests (Table 3). Nests
- 237 were reported from a wide variety of trees and shrubs, revealing great flexibility in this
- 238 species. We found indication of a latitudinal variation along the western flyway in the
- relative use of different nest substrates (Fig. 1). Nests were most commonly situated on
- thorny bushes in more northerly areas, and these were replaced progressively further south
- by broadleaved trees and conifers, later by evergreen trees (*Quercus*) and finally by olive
- 242 groves in southern Iberia.
- 243 The regular presence of climbers ('lianas') on or over the nest was mentioned in some 244 studies from France and UK (Aubineau & Boutin 1998, Browne & Aebischer 2004, Lormée 2015), and suggested as a protection to improve breeding success. In Mediterranean 245 environments, nests were generally more exposed, often on dispersed trees, and devoid of 246 247 climbers (Sáenz de Buruaga et al. 2013, Dias 2016, Arroyo et al. 2019). Further east, in Austria, nests were often situated in prickly bushes, arguably to protect them from corvid 248 predation (Gaitzenauer 1990); in Bulgaria, nests were found predominantly on deciduous 249 broadleaved and fruit trees (Nankinov 1994), but no mention was made of their association 250 251 with thorns or lianas.
- 252

253 Food, and feeding habitats

- 254 The large number of seed types reported in studies from breeding grounds across Europe
- shows the wide variety of seeds consumed by the species (Table 4). Using the four

- categories in Dunn et al.'s (2018) analysis, most taxonomic units on the list of seed types are
- known to occur naturally in the environment (78%), whilst only 11% are cultivated (Table 4).
- 258 Some seed types appeared to be particularly favoured, either because of their size,
- 259 nutritional value or accessibility, including, e.g., species of Amaranthaceae, Asteraceae,
- 260 Boraginaceae, Brassicaceae, Caryophyllaceae, Fabaceae, Geraniaceae, Papaveraceae,
- 261 *Poaceae, Polygonaceae, Primulaceae, Ranunculaceae* and *Violaceae*, as well as nettles
- 262 Urtica. In general, the species was found to feed mainly on annual ruderal plants growing
- wildly in disturbed environments (Fig. 2, Table 4). However, there was not one plant species
- to which Turtle dove abundance or distribution would be particularly linked, and Irby's
- 265 (1875) claims about the close association with *Cerinthe major* in Andalucía, Murton *et al.*'s
- 266 (1964) about *Fumaria officinalis* in Britain or Gutiérrez-Galán *et al.*'s (2019) about *Echium*
- 267 *plantagineum* also in Andalucía probably described only local phenomena, rather than
- 268 general associations.
- 269 We assessed the flowering phenology for the species reportedly taken as food in the Iberian
- 270 Peninsula (Dias & Fontoura 1996, Jiménez et al. 1992, Gutiérrez-Galan & Alonso 2016). This
- 271 showed that most species mentioned had long flowering periods (starting in April or before,
- and finishing in June-July or later), with many species taken showing flowering peaks in April
- 273 and June (Fig. 3).
- 274 Few studies analysed the use of foraging habitat separately from that of breeding habitat.
- 275 Turtle doves were mentioned to feed invariably on the ground, with several studies
- 276 describing their principal habitat requirement for feeding as weed-rich areas with low open
- 277 vegetation cover, hayfields, field strips, tracks and also as an herbaceous understorey within
- forests or on land disturbed through tillage, burning or grazing (Mason & Macdonald 2000,
- 279 Browne & Aebischer 2003a, Bakaloudis *et al.* 2009, Dias *et al.* 2013, Gutiérrez-Galán *et al.*
- 280 2019, Moreno-Zarate *et al.* 2020, Vreugdenhil-Rowlands 2020). Birds tended to feed more
- often in natural environments during the first half of the breeding season and there was
- 282 generalised use of man-made structures (spilt grain, livestock feed, manure heaps,
- 283 maintained feeding sites and harvested stubbles) during the second half (Browne 2002,
- Browne & Aebischer 2003a, Gutiérrez-Galán & Alonso 2016, Dunn et al. 2018). The use of
- supplementary food (grain) provided during or at the end of the breeding season has thus
- been suggested as an emergency conservation measure for the species (Fisher *et al.* 2018)
- and is regularly used as part of hunting management
- 288 (https://www.fundacionartemisan.com/investigacion/ pirte). A study in Spain (Rocha &
- 289 Quillfeldt 2015) showed that sites where grain had been provided had a higher young/adult
- 290 ratio in the birds observed by mid-August, suggesting that local breeding success could have
- been enhanced. On the other hand, Dunn *et al.* (2021) did not find better breeding success
- or better nestling condition in areas where improved foraging habitats had been provided,
- and the physical condition was worse in nestlings fed with crop seeds rather than those fed
- with wild seeds (Dunn *et al.* 2015).

295 Most studies assumed that most foraging occurred within or near the breeding territories 296 and, therefore, authors often recommended conservation interventions intended to provide 297 seed-rich habitat in close proximity to suitable nesting habitat (Browne et al. 2004, Browne 298 & Aebischer 2005, Dunn & Morris 2012, Fisher et al. 2018, Moreno-Zarate et al. 2020). 299 While this could be true for a majority of Turtle dove territories, use of tracking technology 300 has revealed that feeding sites could be spatially disjunct from breeding sites by up to 10 km 301 (Calladine et al. 1997, Browne & Aebischer 2003a, Gutiérrez-Galán & Alonso 2016, Arroyo et 302 al. 2019, Vreugdenhil-Rowlands 2020). A recent study on farmland showed that home range size decreased with an increasing proportion of non-farmed habitat in the home range 303 304 (Dunn et al. 2021), indicating that food was likely more easily obtained in the semi-natural parts of the farmland area; however, the presence of seed-rich habitats led to larger home 305 ranges, suggesting that turtle doves expanded their home ranges to exploit those favoured 306 areas. In general, turtle doves were shown to use grassland for foraging more often than 307 expected from their availability, indicating that it was a preferred foraging habitat. 308

309

310 DISCUSSION

311 The European Turtle Dove as an ecotone species

- 312 Our review has shown that the turtle dove should not be considered to associate
- 313 predominantly to farmland, but rather to the ecotone between forest and farmland, as
- 314 stated by Murton (1968). Overall, large-scale (e.g., national) distribution seemed to be more
- linked to the availability (but not dominance) of forest, and abundance at the landscape
- scale was also higher in woodland than on farmland. However, abundance increased in
- 317 woodland when it was more structurally diverse and it was closer to farmland, and
- abundance on farmland increased with the presence of non-farmland features (e.g., forestpatches, shrubs or hedges), highlighting the preference for a mixture of habitats in this
- 320 species.
- 321 Our review also showed a large variation in nesting substrates and food types consumed by
- 322 turtle doves in line with the species' broad distribution over different habitats; this shows
- that the species can potentially adapt to a variety of habitats as far as they provide
- 324 necessary nesting and feeding resources.
- 325 We discuss these topics below.

326

327 Geographical variation in use of nesting substrates

328 The available studies on nest site selection differed in search methodology, and this may

329 influence the likelihood of finding nests in different substrates: nests situated on bushes or

330 on low broadleaved and evergreen trees are easier for humans to find and they may thus

331 occur disproportionately in studies based on cold searching; when this method was

complemented with radio-tagging the percentage of nests found on conifers and taller trees
was much higher (cfr. Browne & Aebischer 2004, Arroyo *et al.* 2019).

334 However, and despite the potential effect of search methodologies on differences among 335 studies, our review indicated marked geographical differences in the relative use of different substrates. Such differences may be explained by their relative availability. For 336 example, extensive tree crops (almonds, olives) are commoner in southern Europe than in 337 338 the north, and their proportion is even higher in North Africa; there, turtle dove nesting territories are mainly found in agricultural landscapes, mostly irrigated crops dominated by 339 340 orange and olive groves (Hanane & Baamal 2011, Hanane & Besnard 2014, Kafi et al. 2015, Hanane 2016). 341

Additionally, differences in the risk of nest predation could explain the observed differences 342 in nest substrates and characteristics of the nest: height, accessibility and exposure (Lormée 343 2015). The composition of predator communities varies spatially; while recorded predation 344 345 was almost entirely by corvids in Britain (Murton 1968, Browne & Aebischer 2004, Browne et al. 2005), on continental Europe ground-based predators such as snakes and mammals 346 also added to the guild, as did some birds of prey (Gaitzenauer 1990, Peiró 1990, Rocha & 347 Hidalgo 2002, Dias 2016, Sáenz de Buruaga et al. 2016, Arroyo et al. 2019). A strategy to 348 hide nests in closed environments, often protected by thorns, might be a good response to a 349 predominantly avian predation risk, since avian predators generally detect breeding birds 350 from above and based on visual cues (Engel et al. 2020). Nests are often protected by thorns 351 and lianas in northern Europe, and this might be a measure to reduce predation from birds 352 (Aubineau & Boutin 1998, Browne & Aebischer 2005, Lormée 2015). Ground-based 353 predators, on the other hand, may use other cues to locate their prey, and the turtle dove 354 strategy to reduce the probability of being detected and attacked by ground predators may 355 be to distance their nest from the tree trunk, as it has been observed in Mediterranean 356 357 environments (Dias 2016, Arroyo et al. 2019). Whether the choice of nest substrate is 358 related to a hypothetical protection from predators remains to be assessed, however, as 359 well as whether there is a connection between the type of nesting substrate and nest success. So far, there is no evidence that variation in nest failure might be driving population 360 361 trends (Browne 2002, Browne & Aebischer 2004). In contrast, productivity (the number of offspring produced per female and breeding season) in this species might be rather based 362 363 on the ability to quickly produce a replacement clutch after a failed attempt. The number of breeding attempts per season has been suggested to be dependent on body condition and 364 365 ultimately on food availability (Browne 2002). Improving access to abundant food may be more critical than changing conditions at the nesting sites for boosting turtle dove 366 367 populations, something that had been highlighted by the SAP (Fisher et al. 2018). 368

370 Importance of seeds of early-flowering wild plants

- Across the range, turtle doves have been shown to consume a wide variety of plant species.
- 372 The observed geographical variation in the plant species consumed suggests that the actual
- 373 choice is probably dependant on what is locally and temporally variable, but overall our
- 374 review highlights the importance of the seeds of wild plants, and particularly of those that
- flower early and provide seeds at the appropriate time for breeding (Figs. 2 & 3, Table 4).
- 376 During the first weeks after arrival to the breeding grounds, foraging will depend most
- heavily on wild seeds in all habitats, including woodland and farmland (Murton et al. 1964,
- 378 Browne & Aebischer 2003a, Gutiérrez-Galán et al. 2019); crucially, during this time period,
- breeding pairs will have raised their first brood (Arroyo et al. 2019). The first generation of
- 380 chicks must thus be fed primarily on natural seeds, except in the few places where, e.g.,
- 381 birds have access to spilt grain from farmyards being moved from the storage barns
- 382 (Browne & Aebischer 2003a).
- In several parts of the distribution range, it has been shown that there is a shift from wild
- seeds to cultivated seeds as the season progresses (Murton et al. 1964, Browne & Aebischer
- 2004, Browne et al. 2004, Dunn et al. 2015, 2018, Gutiérrez-Galán & Alonso 2016, Gutiérrez-
- Galán et al. 2019; Table 4). There is also a marked historical trend as the main diet has
- 387 shifted from natural to cultivated seeds, particularly evident in places such as the UK, where
- 388 changes in agricultural practices have reduced or removed many of the feeding
- opportunities available in the 1960s and 1970s (Browne & Aebischer 2001, 2004, Browne
- 2002). Because crop seeds are more nutritious than wild seeds (Díaz 1990), they are
- 391 probably preferred when both food types are available; this happens from mid-June in
- 392 southern Europe and progressively northwards.
- 393 A study by Rocha & Quillfeldt (2015) showed that sites where grain had been provided had a 394 higher young/adult ratio among birds present in mid-August, leading to the interpretation 395 that local breeding success could have been enhanced. However, those results could also 396 indicate that juveniles forage more often where food is both abundant and predictable, 397 even if (relatively) far from the breeding site. In other words, such results demonstrate use 398 of anthropogenic food in late summer by juveniles and adults, in line with the home range 399 studies, but they do not necessarily prove better breeding success. Additionally, Dunn et al. 400 (2018) finding that the nestling condition of chicks fed with crop seeds was worse than 401 those fed with wild seeds further emphasizes the benefits of favouring wild plants rather
- than providing crop seeds as supplementary food. Therefore, interventions to improve foodavailability should favour the provision of wild seeds rather than the provision of crop seeds.
- 404

Is there a link between migration phenology and food availability in the early season?

- 406 Given the importance of wild annual seeds highlighted in our review, these results suggest
- 407 that migration phenology may be tuned to the availability of food on arrival from the
- 408 wintering quarters. The turtle dove is one of the very few long-distance migrants that are

- also obligate granivores; of the 99 species of long-distance migratory birds in the Afro-
- 410 Palaearctic system assessed by Moreau (1970), only two larks, three buntings, the Quail
- 411 Coturnix coturnix and the turtle dove are wholly or largely dependent upon seeds; the other
- 412 92 species live on insects, some with a local and temporary supplement of berries.
- 413 Compared to other Afro-Palaearctic bird species, the spring migration of the European
- 414 Turtle Dove takes place relatively late in the season, with the bulk of birds arriving to the
- European shores between the end of April and early May. Irby (1875) and Brú (1913)
- already noticed this comparatively late phenology in the 19th century; the same pattern was
- observed through the 20th century (Bernis & Castroviejo 1968, Nankinov 1994, Urcun *et al.*
- 418 1995, Tryjanowski *et al.* 2002) and still continues at present (Fink *et al.* 2020). This late
- 419 migration phenology may be an evolutionary adaptation to arrive to the breeding grounds
- 420 when sufficient food is available, and not before.
- 421

422 Recommendations for habitat management to favour Turtle doves

423 As a globally-threatened species (BirdLife International 2019), the Turtle dove has justifiably

- 424 received much attention from the conservation and scientific communities, who have
- 425 proposed a number of practical habitat management measures aimed at reducing or
- 426 reversing its ongoing population decline (Browne *et al.* 2004, Browne & Aebischer 2005,
- 427 Bakaloudis et al. 2009, Dunn et al. 2015, Marx & Quillfeldt 2018). The internationally agreed
- 428 Species Action Plan (Fisher *et al.* 2018) provides a list of recommendations for management
- 429 with the objective to halt the species decline in the decade 2018-2028, and should be
- 430 implemented as a matter of priority.
- 431 This review complements the Species Action Plan with a more specific analysis of habitat
- 432 associations in the species. In particular, evidence of the association of breeding numbers
- 433 with type of habitat, or with certain habitat features, allows making suggestions for
- 434 potential habitat interventions to boost turtle dove densities. Such improvements could play
- 435 an essential role in consolidating population growth when they are linked with measures to
- 436 increase survival (for example, through hunting regulations). Our review indicates that the
- 437 most efficient habitat management interventions would depend on the dominant landscape
- 438 (farmland or woodland), but that overall those interventions should seek to increase the
- 439 mixing of farmland and woodland, i.e., to augment the ecotone between them. In other
- 440 words, management actions to favour turtle doves should aim to retain or recover elements
- of heterogeneity in the landscape, combining and integrating patches of farmland, grasslandand forest in a mosaic pattern where possible. This means, in woodland, opening the canopy
- 443 through thinning (if dense), creating forest clearings and preventing their subsequent
- 444 encroachment; and on farmland, retaining or creating patches of shrub or areas with trees.
- In all cases, it is important to ensure the provision of areas with high food availability, which
- is accessible for turtle doves, i.e. herbaceous grasslands with low vegetation height. Given
- the turtle dove's specialised diet on seeds, and the importance of annuals in their diet (Fig.

448 4, Table 4), habitat management interventions aimed at increasing food availability at the 449 beginning of the breeding period may allow earlier breeding and thus increased number of 450 breeding attempts over the breeding period, something that forms the basis of conservation 451 actions for the species in the UK (Browne & Aebischer 2004, Dunn & Morris 2012, Dunn et 452 al. 2015, 2021). In southern latitudes, food availability in the early season may be less 453 limiting. It is generally assumed that farmland intensification there is less acute, and ruderal 454 plants are still widespread; at the same time, climate allows for early flowering (Fig. 3) in 455 southern Europe. However, it would be critical to make sure that this is still the case, and to favour the proliferation of early-flowering wild plants, e.g., by maintaining grassy margins 456 457 between farmland plots, keeping weedy tracks on farmland and woodland, as well as maintaining forest clearings through herbivory so they do not become encroached. Some of 458 459 the studies in our review specifically suggest that maintaining extensive herbivory would be beneficial for this aim (particularly in forest), and this could be achieved either with wild 460 ungulates or extensive livestock farming (Gutiérrez-Galán & Alonso 2016, Gutiérrez-Galán et 461 al. 2019). 462 In summary, priority recommended actions in tree-dominated areas include: 463 clear forest undergrowth to provide an open forest structure with only an 464 • 465 herbaceous understorey; this can be part of fire prevention management maintain or introduce grazing in forest areas, by livestock or wild ungulates, at low 466 467 densities and allowing for the proliferation of certain wildflowers (such as Echium plantagineum and Amaranthus deflexus) known to be part of the Turtle dove's diet 468 On the other hand, priority recommended actions on farmland-dominated areas include: 469 maintain or promote elements of non-farmland habitats (natural grasslands, patches 470 • of forest, shrub) 471 promote complex cultivation landscapes including grassy field margins and open 472 • 473 areas (e.g., fallow land being ploughed in late winter) wherever possible after harvesting of cereal crops, retain stubble at least until October so that turtle 474 doves have opportunities to feed on grain leftovers and ruderal plants growing in 475 stubble (e.g., Chenopodium album); where grain storage occurs, allow birds to access 476 spilt grain. 477 On both farmland and woodland landscapes, it would probably be useful to retain or open 478 unpaved tracks with medium levels of disturbance (e.g., through public use) that allow for 479 the proliferation of ruderal plants and other annuals in their margins, especially early-480

481 flowering ones, and to allow those plants to complete their full reproductive cycle and to

offer seeds. Additionally, it would be necessary to ensure that enough suitable breeding

483 habitat is available for Turtle doves, adapted to the local choice of nest site characteristics.

485 Conclusions

- 486 The Turtle dove is one of many migratory landbirds that are in decline in the Afro-
- 487 Palaearctic system, many of which also have vast distribution ranges and therefore occupy
- also an ample selection of habitats. Our review highlights that for widespread species,
- 489 knowledge on habitat associations obtained at a small part of their vast range may not be
- 490 representative of what happens elsewhere and should not be generalised. When designing
- 491 habitat interventions to promote the conservation of the species, it may therefore be
- 492 necessary to have evidence of habitat relationships from a large part of the range. In the
- case of the turtle dove, most of the evidence analysed in this review comes from studies in
- the United Kingdom, France, Spain and Portugal and it focuses on the population that
- migrates along the western flyway (Marx *et al.* 2016, Fisher *et al.* 2018, Lormée *et al.* 2020).
- 496 In contrast, a comparatively reduced number of studies are available for the central-eastern
- flyway population, which highlights the need for more evidence from that part of the range.
- Finally, our review highlights that for the many declining species that favour the ecotonebetween woodland and farmland in the Afro-Palaearctic system, forestry and agricultural
- 500 policies need to be combined to provide the right conditions. The case of the turtle dove
- 501 provides compelling evidence that too much of any one thing (farmland or woodland) is
- 502 detrimental to the abundance of the species, as is too little. Management interventions are
- needed in both tree-dominated and farmland-dominated landscapes, to provide for the
 combination of open forest interspersed with low grazing areas and complex cultivation
- 505 systems with small parcels of mixed crop types, including woody permanent crops, where
- 506 turtle dove populations have been shown to fare better. This may make it more complicated
- as more actors need to be involved. Also, it may make it more difficult to use certain
- resources (e.g. CAP funds) to provide exactly the right combination of measures needed in
- all places, as they may not necessarily be applicable in woodland. This realisation highlights
- 510 the need to look for joint initiatives between forestry, farming and conservation to
- 511 guarantee the continuation of sustainable practices and the preservation of biodiversity-rich
- areas in the human-dominated landscapes found across most of Europe.
- 513

515 **REFERENCES**

516 Arroyo, B., Moreno-Zarate, L., Fernández Tizón, M., Sardà-Palomera, F. & Bota, G. 2019. 517 Parámetros poblacionales críticos para la tórtola europea: aplicaciones para su gestión. 518 Informe para la Fundación Biodiversidad, 32 p. 519 Aubineau, J. & Boutin, J.-M. 1998. L'impact des modalités de gestion du maillage bocager sur les 520 colombidés (columbidae) nicheurs dans l'ouest de la France. Gibier Faune Sauvage 15: 55-521 63. Bakaloudis, D.E., Vlachos, C.G., Chatzinikos, E., Bontzorlos, V. & Papakosta, M. 2009. Breeding 522 523 habitat preferences of the turtledove (Streptopelia turtur) in the Dadia-Soufli National Park and its implications for management. Eur. J. Wildl. Res. 55: 597. 524 525 Baptista, L.P., Trail, P.W., Horblit, H.M., Boesman, P.D.F., Sharpe, C.J., Kirwan, G.M. & Garcia, 526 E.F.G. 2020. European Turtle-Dove (Streptopelia turtur), version 1.0. In: Birds of the World. Cornell Lab of Ornithology, Ithaca, NY, USA. 527 528 Bermúdez, A.O. 2020. Ecología y selección de hábitat de la tórtola común (Streptopelia turtur 529 Linnaeus, 1758) y tórtola turca (Streptopelia decaocto Frivaldszky, 1838) en el Este de España. Tesis de doctorado. Universidad de Valencia. 530 531 Bernis, F. & Castroviejo, J. 1968. Aves de las islas Columbretes en primavera. Ardeola 12: 143–163. 532 Bijlsma, R.G. 1985. De broedbiologie van de Tortelduif Streptopelia turtur. Het Vogeljaar 33: 225-533 232. BirdLife International. 2015. Streptopelia turtur. European Red List of Birds. Office for Official 534 535 Publications of the European Communities Luxembourg. 536 BirdLife International. 2019. Streptopelia turtur. The IUCN Red List of Threatened Species 2019: 537 e.T22690419A154373407. https://dx.doi.org/10.2305/IUCN.UK.2019-3.RLTS.T22690419A154373407.en. Downloaded on 11 March 2021. 538 BirdLife International. 2021. Species factsheet: Streptopelia turtur. BirdLife International (2021) 539 540 Species factsheet: Streptopelia turtur. Downloaded from http://www.birdlife.org on 541 11/03/2021. Boutin, J.M. & Lutz, M. 2007. Management plan for turtle dove (Streptopelia turtur) 2007–2009. 542 543 Eur. Comm. Luxemb. 544 Browne, S.J. 2002. The breeding ecology of a declining farmland bird: the turtle dove Streptopelia 545 *turtur*. PhD thesis, De Montfort University. 546 Browne, S.J. & Aebischer, N.J. 2003a. Habitat use, foraging ecology and diet of Turtle Doves 547 *Streptopelia turtur* in Britain. *Ibis* **145**: 572–582.

- Browne, S.J. & Aebischer, N.J. 2003b. Temporal changes in the migration phenology of turtle doves
 Streptopelia turtur in Britain, based on sightings from coastal bird observatories. J. Avian
 Biol. 34: 65–71.
- 551 **Browne, S.J. & Aebischer, N.J.** 2004. Temporal changes in the breeding ecology of European Turtle 552 Doves *Streptopelia turtur* in Britain, and implications for conservation. *Ibis* **146**: 125–137.
- Browne, S.J. & Aebischer, N.J. 2005. Studies of West Palearctic birds: turtle dove. *Br. Birds* 98: 58–
 72.
- Browne, S.J., Aebischer, N.J. & Crick, H.Q.P. 2005. Breeding ecology of Turtle Doves *Streptopelia turtur* in Britain during the period 1941-2000: An analysis of BTO nest record cards. *Bird Study* 52: 1–9.
- Browne, S.J., Aebischer, N.J., Yfantis, G. & Marchant, J.H. 2004. Habitat availability and use by
 Turtle Doves *Streptopelia turtur* between 1965 and 1995: an analysis of Common Birds
 Census data. *Bird Study* 51: 1–11.
- 561 Brú, F. 1913. Notas de caza. José Guix Ed., Valencia.
- 562 Calladine, J.R., Buner, F. & Aebischer, N.J. 1997. The summer ecology and habitat use of the Turtle
 563 Dove: A pilot study. English Nature.
- 564 Camprodon, J. & Brotons, L. 2006. Effects of undergrowth clearing on the bird communities of the
 565 Northwestern Mediterranean Coppice Holm oak forests. *For. Ecol. Manag.* 221: 72–82.
- 566 Dias, S. & Fontoura, A.P. 1996. The summer diet of the turtle-dove (*Streptopelia turtur*) in Southern
 567 Portugal. *Rev. Florest. Port.* 9: 227-241.
- Dias, S., Moreira, F., Beja, P., Carvalho, M., Gordinho, L., Reino, L., Oliveira, V. & Rego, F. 2013.
 Landscape effects on large scale abundance patterns of turtle doves *Streptopelia turtur* in
 Portugal. *Eur. J. Wildl. Res.* 59: 531–541.
- 571 Dias, S.M. de A. 2016. Critérios para a gestão sustentável das populações de rola-brava [*Streptopelia turtur* (L.)] em Portugal. Padrões de abundância, reprodução e pressão cinegética. Tese
 573 doctoral, Universidad de Lisboa.
- 574 **Dunn, J.C. & Morris, A.J.** 2012. Which features of UK farmland are important in retaining territories 575 of the rapidly declining Turtle Dove *Streptopelia turtur*? *Bird Study* **59**: 394–402.
- Dunn, J.C., Morris, A.J., Grice, P.V. & Peach, W.J. 2021. Effects of seed-rich habitat provision on
 territory density, home range and breeding performance of European Turtle Doves
 Streptopelia turtur. Bird Conserv. Int. 1–20.
- 579 Dunn, J.C., Morris, A.J., Grice, P. V & Dunn, J.C. 2015. Testing bespoke management of foraging
 580 habitat for European Turtle Doves *Streptopelia turtur. J. Nat. Cons.* 25: 23-34.

- Dunn, J.C., Stockdale, J.E., Moorhouse-Gann, R.J., McCubbin, A., Hipperson, H., Morris, A.J., Grice,
 P. V & Symondson, W.O.C. 2018. The decline of the Turtle Dove: Dietary associations with
 body condition and competition with other columbids analysed using high-throughput
 sequencing. *Mol. Ecol.* 27: 3386–3407.
- Engel, N., Végvári, Z., Rice, R., Kubelka, V. & Székely, T. 2020. Incubating parents serve as visual
 cues to predators in Kentish plover (*Charadrius alexandrinus*). *PLoS ONE* 15: e0236489.
 https://doi.org/10.1371/journal.pone.0236489
- Fink, D., Auer, T., Johnston, A., Strimas-Mackey, M., Robinson, O., Ligocki, S., Hochachka, W.,
 Wood, C., Davies, I., Iliff, M. & Seitz, L. 2020. European Turtle Dove eBird Status and
 Trends.
- Fisher, I., Ashpole, J., Scallan, D., Proud, T. & Carboneras, C. 2018. International Single Species
 Action Plan for the conservation of the European Turtle-dove *Streptopelia turtur* (2018 to
 2028). *Luxemb. Eur. Comm.*
- Fuller, R.J., Hinsley, S.A. & Swetnam, R.D. 2004. The relevance of non-farmland habitats, uncropped
 areas and habitat diversity to the conservation of farmland birds. *Ibis* 146: 22–31.
- Fuller, R.J. & Moreton, B.D. 1987. Breeding Bird Populations of Kentish Sweet Chestnut (*Castanea sativa*) Coppice in Relation to Age and Structure of the Coppice. J. Appl. Ecol. 24: 13.
- 598 Gaitzenauer, K. 1990. Die Bedeutung des Brutbiotopes der Turteltaube (*Streptopelia turtur*) im
 599 Seewinkel im Hinblick auf den Artenschutz. *BFB-Ber.* 74: 117–127.
- Gargallo, G., Lozano, C.B., i Àlvaro, J.C., Clarabuch, O., Escandell, R., Iborra, G.M.L., Idrissi, H.R.,
 Robson, D. & Suárez, M. 2011. Spring migration in the western Mediterranean and NW
 Africa: the results of 16 years of the *Piccole Isole* project. *Monogr. Mus. Ciènc. Nat.* 6: 1–364.
- 603 Genard, M. 1989. Contribution à la connaissance de la tourterelle des bois (*Streptopelia turtur*) en
 604 Gironde (France): migration et nidification. *Nos Oiseaux* 40: 11–24.
- 605 Gutiérrez, J.E. 2001. Les populations de tourterelles des bois en Andalousie. *Faune Sauvage* 253: 36–
 606 43.
- 607 Gutiérrez-Galán, A. 2016. Aspectos aplicados de la ecología de la tórtola común (*Streptopelia turtur* 608 L.) en un ambiente forestal mediterráneo. Tesis doctoral, Universidad Politécnica de Madrid.
- 609 Gutiérrez-Galán, A. & Alonso, C. 2016. European Turtle Dove *Streptopelia turtur* diet composition in
 610 Southern Spain: the role of wild seeds in Mediterranean forest areas. *Bird Study* 63: 490–
 611 499.
- Gutiérrez-Galán, A., López Sánchez, A. & Alonso González, C. 2019. Foraging habitat requirements
 of European Turtle Dove *Streptopelia turtur* in a Mediterranean forest landscape. *Acta* Ornithol. 53: 143–154.

- Hanane, S. 2016. Effects of location, orchard type, laying period and nest position on the
 reproductive performance of Turtle Doves (*Streptopelia turtur*) on intensively cultivated
 farmland. *Avian Res.* 7: 4.
- Hanane, S. & Baamal, L. 2011. Are Moroccan fruit orchards suitable breeding habitats for Turtle
 Doves *Streptopelia turtur*? *Bird Study* 58: 57–67.
- Hanane, S. & Besnard, A. 2014. Are nest-detection probability methods relevant for estimating
 turtle dove breeding populations? A case study in Moroccan agroecosystems. *Eur. J. Wildl. Res.* 60: 673–680.
- 623 Irby, L.H.L. 1875. *The Ornithology of the Straits of Gibraltar*. R.H. Porter, London.
- Kafi, F., Hanane, S., Bensouilah, T., Zeraoula, A., Brahmia, H. & Houhamdi, M. 2015. Les facteurs
 déterminants le succès de reproduction de la Tourterelle des bois (*Streptopelia turtur*) dans
 un milieu agricole Nord-Africain. *Rev. Ecol. (Terre et Vie)* 70: 271-279.
- Keller, V., Herrando, S., Voříšek, P., Franch, M., Kipson, M., Milanesi, P., Martí, D., Anton, M.,
 Klvaňová, A., Kalyakin, M. V, Bauer, H.-G. & Foppen, R.P.B. 2020. European Breeding Bird
 Atlas 2: Distribution, Abundance and Change. European Bird Census Council & Lynx Edicions,
 Barcelona.
- Klee, I. De. 2019. The Vegetation of the Pig Rootled Areas at Knepp Wildland and their use by
 Farmland Birds. MSc thesis, Imperial College London.
- Kotov, A.A. 1974. The ecology of the Turtle Dove in the southern Urals. *Bull. Mosc. Soc. Nat. Biol. Ser.* 79: 36–43.
- Kraus, M., Krauss, W. & Mattern, U. 1972. Zur verbreitung der Turteltaube (Streptopelia turtur) in
 Nordbayern. Anz Ornithol Ges Bayern 11: 263–268.
- 637 Lormée, H. 2015. Importance de l'habitat bocager pour une espèce à enjeu. *Faune Sauvage* 308: 22638 24.
- Lormée, H., Barbraud, C., Peach, W., Carboneras, C., Lebreton, J.D., Moreno-Zarate, L., Bacon, L. &
 Eraud, C. 2020. Assessing the sustainability of harvest of the European Turtle-dove along the
 European western flyway. *Bird Conserv. Int.* 30: 506-521. doi:10.1017/S0959270919000479
- Marx, M. 2018. Population connectivity of European Turtle Doves (*Streptopelia turtur*) Threats
 affecting European populations and modelling of species-habitat relationships at German
 breeding grounds. PhD thesis, Justus-Liebig-Universität Gießen, Gießen.
- Marx, M., Korner-Nievergelt, F. & Quillfeldt, P. 2016. Analysis of ring recoveries of European Turtle
 doves *Streptopelia turtur*—Flyways, migration timing and origin areas of hunted birds. *Acta Ornithol.* 51: 55–70.
- Marx, M. & Quillfeldt, P. 2018. Species distribution models of European Turtle Doves in Germany
 are more reliable with presence only rather than presence absence data. *Sci. Rep.* 8: 1–13.

- Mason, C.F. & Macdonald, S.M. 2000. Influence of landscape and land-use on the distribution of
 breeding birds in farmland in eastern England. J. Zool. 251: 339–348.
- Menzel, A., Sparks, T.H., Estrella, N. & Eckhardt, S. 2005. 'SSW to NNE' North Atlantic Oscillation
 affects the progress of seasons across Europe. *Glob. Change Biol.* 11: 909–918.
- Moreau, R.E. 1970. Changes in Africa as a Wintering Area for Palaearctic Birds. *Bird Study* 17: 95–
 103.
- Moreno Zárate, L. 2021. The status and hunting of European Turtle-dove (*Streptopelia turtur*) in
 Spain. PhD thesis, Universidad de Castilla-La Mancha, Ciudad Real.
- Moreno-Zarate, L., Estrada, A., Peach, W. & Arroyo, B. 2020. Spatial heterogeneity in population
 change of the globally threatened European turtle dove in Spain: The role of environmental
 favourability and land use. *Divers Distrib.* 26: 818–831. https://doi.org/10.1111/ddi.13067.
- 661 **Murton, R.K.** 1968. Breeding, migration and survival of Turtle Doves. *Br Birds* **61**: 193–212.
- Murton, R.K., Westwood, N.J. & Isaacson, A.J. 1964. The feeding habits of the Woodpigeon
 Columba palumbus, Stock Dove *C. oenas* and Turtle Dove *Streptopelia turtur*. *Ibis* 106: 174–
 188.
- Nankinov, D. 1994. The breeding biology of the turtle dove (*Streptopelia turtur*) in Bulgary. *Gibier Faune Sauvage* 11: 155–165.
- 667 Newton, I. 1995. Relationship between breeding and wintering ranges in Palaearctic-African
 668 migrants. *Ibis* 137: 241–249.
- 669 Norris, C.A. 1960. The breeding distribution of thirty bird species in 1952. *Bird Study* **7**: 129–184.
- 670 **PECBMS**. 2020. Pan-European Common Bird Monitoring Scheme. https://pecbms.info.
- 671 Peiró, V. 1990. Aspectos de la reproducción de la tórtola común (Streptopelia turtur, L.) en Madrid.
 672 *Mediterránea Ser. Estud. Biológicos N 12 Mayo 1990 Pp 89-95.*
- 673 Rocha, G. 1999. Análisis de los Factores que Afectan al Estatus de la Tórtola Común (*Streptopelia turtur*) en Extremadura. Tesis doctoral, Universidad de Extremadura, Cáceres.
- 675 Rocha, G. & Hidalgo, S. 2002. La tórtola común Streptopelia turtur. Análisis de los factores que
 676 afectan a su status. Universidad de Extremadura, Servicio de Publicaciones.
- 677 Rocha, G. & Quillfeldt, P. 2015. Effect of supplementary food on age ratios of European turtle doves
 678 (Streptopelia turtur L.). *Anim. Biodivers. Conserv.* 38: 11–21.
- Sáenz de Buruaga, M., Canales, F. & Robles, J.L. 2016. Estudio sobre la reproducción de la tórtola en
 España | Trofeo caza. Downloaded from https://www.trofeocaza.com/caza menor/reportajes-caza-menor/caza-menor-nacional/estudio-sobre-la-reproduccion-de-la tortola-en-espana/ on 11 March 2021.

- Sáenz de Buruaga, M., Onrubia, A., Fernández-García, J.M., Campos, M.Á., Canales, F. & Unamuno,
 J.M. 2012. Breeding habitat use and conservation status of the turtle dove *Streptopelia turtur* in Northern Spain. *Ardeola* 59: 291–300.
- Tree, I. 2018. Creating a mess The Knepp Rewilding Project. *Bull. Chart. Inst. Ecol. Environ. Manag.* 100: 29–34.
- Tryjanowski, P., Kuźniak, S. & Sparks, T. 2002. Earlier arrival of some farmland migrants in western
 Poland. *Ibis* 144: 62–68.
- 690 Urcun, J.-P., Gougeon, ludovic, Lebost, E. & Le Bris, Y. 1995. Etude de la migration prénuptiale à la
 691 Pointe de Grave (Gironde): printemps 1994. Ligue pour la protection des oiseaux, 72 pp.
- 692 Vreugdenhil-Rowlands, J. 2020. Turtle Doves in a Changing Landscape. Gaining Insight into the Daily
 693 Movements of Turtle Doves in relation to the landscape. Mid-Project Report: Field Season
 694 2019, 68 pp.
- 695

697 FIGURE LEGENDS.

698

Figure 1. Relative proportion of different nest substrates used by Turtle doves for nesting in
different study sites in Europe. Locations are ranked by latitude along the x axis, from
northernmost (left) to southernmost (right).

702

Figure 2. Proportion of plant species mentioned as food taken by turtle doves (Table 4) in relation to whether they are annual, biannual or perennial (A) or in relation to their type (B). In the latter, categories follow the classification developed by Dunn et al. (2018): "brassica" (any form of Brassicaceae plant family, either provisioned, cultivated or wild); "cultivated" (crop plants and seed mixes sown to provide seed for game or wild birds); "fed" (seed from anthropogenic source, such as bird tables); "wild" (any wild plant species).

709

710 Figure 3. Flowering phenology of plant species mentioned as turtle dove food in the Iberian

711 Peninsula, Lines indicate the number of species that are described to have a peak flowering

season in that month. Based on the information available on the project Flora-On website

713 from the Portuguese Botanical Society, https://flora-on.pt.





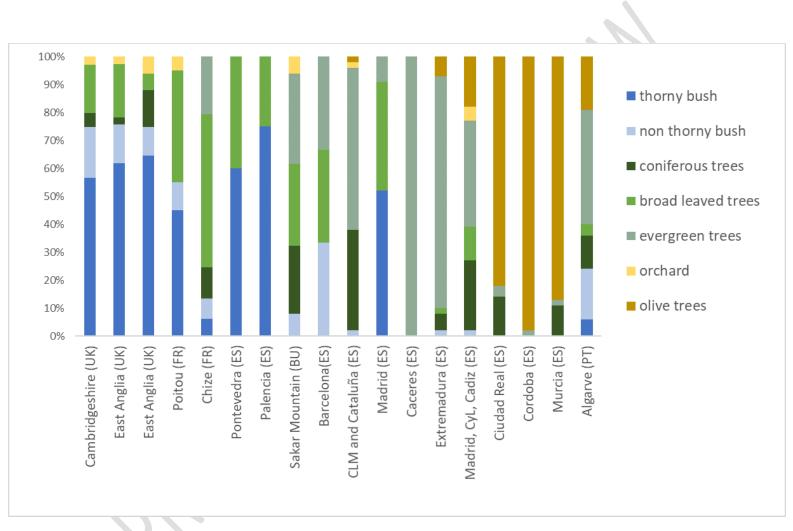


Figure 1. Relative proportion of different nest substrates used by Turtle doves for nesting in different study sites in Europe. Locations are
 ranked by latitude along the x axis, from northernmost (left) to southernmost (right).

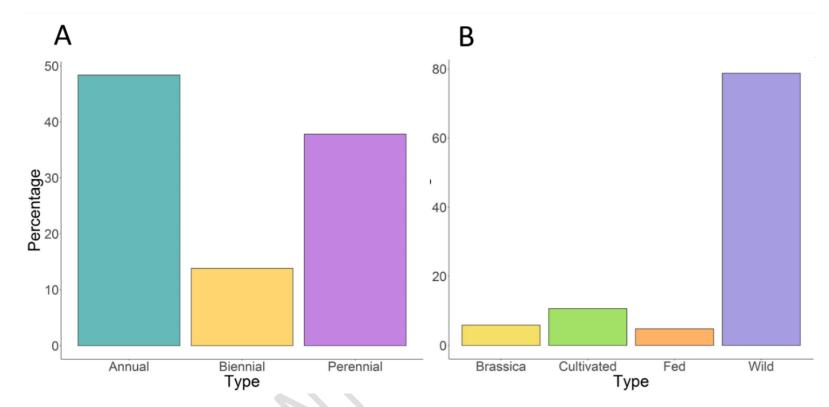


Figure 2. Proportion of plant species mentioned as food taken by turtle doves (Table 4) in relation to whether they are annual, biannual or perennial (A) or in relation to their type (B). In the latter, categories follow the classification developed by Dunn et al. (2018): "brassica" (any form of Brassicaceae plant family, either provisioned, cultivated or wild); "cultivated" (crop plants and seed mixes sown to provide seed for

game or wild birds); "fed" (seed from anthropogenic source, such as bird tables); "wild" (any wild plant species).

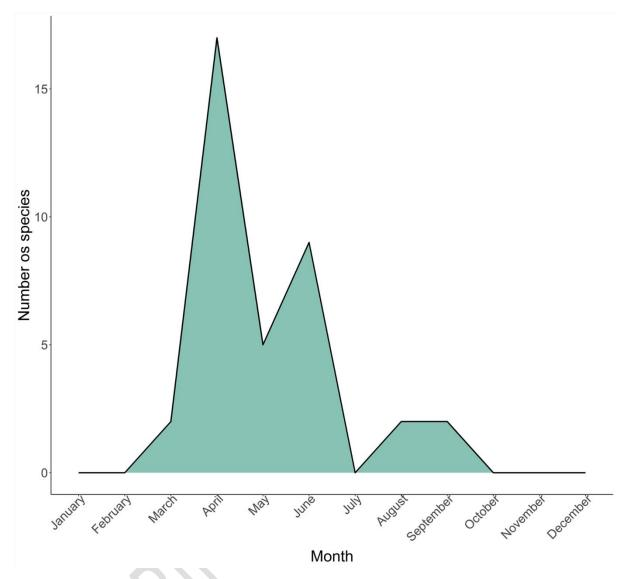


Figure 3. Flowering phenology of plant species mentioned as turtle dove food in the Iberian
Peninsula, Lines indicate the number of species that are described to have a peak flowering
season in that month. Based on the information available on the project Flora-On website
from the Portuguese Botanical Society, https://flora-on.pt.

Table 1a. Summary of main findings of the 32 studies reviewed that assessed the relationship between European Turtle Dove abundance (in the broad
 sense, including density, variation in numbers, etc.) and occurrence with habitat.

Area	Country	Study period	Variable analysed	Main Effect	Туре	Reference
United Kingdom	UK	1960-1962 and 1966	nest abundance	Preferred habitat: ecotone where deciduous woodland gives way to open grassland. Fewer nests in conifer woodland and bushy heaths than expected from availability.	peer-reviewed paper	Murton 1968
United Kingdom	UK	<1990´s	review of previous literature	Densities of TD on farmland ca. half than in woodland during 1968-72. Within woodland habitats, TD favour scrub rather than pure woodland stands.	peer-reviewed paper	Browne & Aebischer 2005
United Kingdom	UK	1965-1995	Suitable woodland areas support densities up to 6.5 times higher than on farmland. On farmland, density positively related to the amount of hedgerow and woodland edge per unit area.		peer-reviewed paper	Browne <i>et al</i> . 2004
Kent	UK	1975-1984	After coppicing, TD numbers in a Castanea silva forest peaked at 14 years,		peer-reviewed paper	Fuller & Moreton 1987
United Kingdom	UK	1988-1991	relative abundance	Higher abundance in 10km squares with higher proportion of farmland (>70%)	peer-reviewed paper	Fuller <i>et al</i> . 2004
United Kingdom	UK	1990-1992	occurrence probability	TD use of woodland positively influenced by habitat diversity (associations with shrubby vegetation) and negatively influenced by density of canopy	peer-reviewed paper	Hinsley <i>et al</i> . 1995
NE Essex	UK	1994-1996	territory density	Strong preferences for residential areas, scrub and woodland. Hedgerows used less often than expected.	peer-reviewed paper	Mason & Macdonald 2000
East Anglia	UK	1996	nest density	Nest density in a study area dominated by woodland higher than in another dominated by farmland	peer-reviewed paper	Calladine et al. 1997
SE England	υк	2008-2010	retained/lost territories and local abundance	TD more likely to be retained in sites with larger areas of established scrub and greater volumes of hedgerows, less likely in areas with grazed land. Abundance positively related to established area of scrub, volume of hedgerows and area of standing water	peer-reviewed paper	Dunn & Morris 2012
Essex, Suffolk, Cambridgeshire and Norfolk	UK	2011-2014	Territory density	Abundance of territorial TD declined more slowly on sites with accessible seed-rich intervention plots. Importance of non-farmed habitats (lightly grazed and semi-natural grassland, amenity land, fallows) for breeding TDs	peer-reviewed paper	Dunn et al. 2021
Knepp, W Sussex	UK	2012-2018	territory density	Number of territories increased from 0 to 16 following rewilding of former intensive farmland by allowing vegetation to grow freely and introducing herbivores and pigs; rootling effect of pigs shown to favour ruderal plants but effect on TD unproven	popular science; MSc thesis	Tree 2018; de Klee 2019

Zuidwest-Veluwe	NL	1977-1981	territory density	Highest densities found in conifer and mixed woodland and residential areas; intermediate densities in city gardens and low-scale farmland; lowest densities in floodplains, heaths and large-scale farmland	peer-reviewed paper	Biljsma 1985
Seewinkel	AT	1987-1989	nest density	In a context of farmland, nest density higher in thick shrub, dense or open forests with understorey, riparian forest and windbreaks than in open younger forests or forests without understorey.	peer-reviewed paper	Gaitzenauer 1990
Central-southern Bulgaria	BG	2016-2019	abundance	Higher density in riparian and oak forests, lower densities on farmland. Coniferous plantations and strips of trees on farmland used less often than expected from availability.	peer-reviewed paper	Gruychev 2020
Germany	DE	1998-1999 and 2013- 2016	used/unused sites	Presence retained in areas with dense deciduous forest and middle age		Kleemann & Quillfeldt 2014
Spain	ES	1989	nest density	nest density Highest nest densities on two farmland areas including abundant almond or olive groves, and one farmland area with abundant shrub		Fernandez & Camacho 1989
Extremadura	ES	1996-1997	nest density	Nest density in wooded pastureland (dehesas) higher than in other habitats. Within dehesas, nest density increased with higher percentage of cultivated cereal, and where no herbicides applied.	book	Rocha & Hidalgo 2002
Andalucía	ES	1997-1998	abundance	Highest densities found in poplar plantations, followed by Mediterranean forest, olive groves and pine forest. Marginal farmland, upland heaths and Eucaliptus plantations had lowest densities.	popular science	Gutiérrez 2001
Catalonia	ES	1999-2002	abundance	Wildfire prevention works in Holm oak forest led to colonisation by TD when undergrowth cleared, and forest thinned out.	peer-reviewed paper	Camprodon & Brotons 2006
Alicante	ES	2001-2004	Presence/ abundance	TD presence favoured by shrub-pine mixed habitats in semi-arid, tree crops and pine forests, and extension of unpaved roads. Abundance only predicted by number of water bodies nearby.	PhD thesis	Bermúdez 2020
Basque Country	ES	2006	abundance	Density higher in riparian forests and in woodland than on farmland, but abundance in forest tended to decrease when tree cover >40%.	peer-reviewed paper	Sáenz de Buruaga et al. 2012
Catalonia	ES	2002-2011	abundance trends	TD abundance trends negatively related to farmland abandonment (shrub encroachment within farmland) but positively to % forest	peer-reviewed paper	Herrando et al. 2014
Catalonia	ES	2002-2013	abundance	TD abundance positively associated to % of forest.	peer-reviewed paper	Herrando et al. 2016
Jaén	ES	2014-2015	abundance	Local abundance in agroforest area higher in points closer to crops and with higher availability of wild seed cover.	peer-reviewed paper	Gutiérrez-Galán et al. 2018
Spain	ES	1996-2016	abundance and trends			Carricondo 2016

Spain	ES	1996-2017	abundance trends	More negative trends in areas dominated by forest, 'dehesas', transitional woodland or sclerophyllous vegetation. Trends stable in areas dominated by olive orchards and positive in areas dominated by complex cultivation.	peer-reviewed paper	Moreno-Zarate et al. 2020
Vendée and Deux Sèvres	FR	1995-1997	territory density	Density of singing males correlated with length of hedges	conference proceedings	Aubineau & Boutin 1998
Hungary	HU	1999-2002	abundance and occupancy	Higher density in forest habitats, but habitat occupancy higher in mixed habitats (farmland and forest)	peer-reviewed paper	Szep et al. 2012
NE Greece	GR	2001-2002	used/unused sites	Used sites had higher canopy cover and higher density of medium size pine trees. Unused sites had higher density of mature pine trees.	peer-reviewed paper	Bakaloudis et al. 2009
Po Plain	IT	2015	occurrence	Occurrence probability higher in areas with high tree cover (semi-natural forests, poplar plantations) and areas with many shrubs and hedgerows. Areas with high proportion of crops were avoided	peer-reviewed paper	Chiatante et al. 2020
Portugal	РТ	2002-2003	frequency of occurrence	Abundance positively related to broadleaved forests and pine stands without woody understorey. Also positive effect of the density of woody linear habitats and permanent crops (including olives/orchards)	peer-reviewed paper	Dias et al. 2013
Portugal	РТ	2003-2004 territory density		In woodland areas, highest densities in pine forests or mixed stands, avoiding broadleaved stands, agroforestry areas or eucalyptus forests. In areas dominated by mosaic landscapes, highest densities in orchards and vineyards, riparian galleries and shrubs.	PhD thesis	Dias 2016

K

- 734 **Table 1b.** Summary of main findings of the 32 studies reviewed that assessed the relationship
- between European Turtle Dove abundance (in the broad sense, including density, variation in
- numbers, etc.) and occurrence with habitat. Results of direct comparison between habitats, and
- 737 favourable elements in each major habitat type.

Reference	Country	Preferred habitat	Favourable elements (woodland)	Favourable elements (farmland)
Murton 1968	UK	Forest-Farmland ecotone	Broadleaved > coniferous	
Browne & Aebischer 2005	UK	Woodland > Farmland	Scrub	
Browne et al. 2004	UK	Woodland > Farmland		Hedge and woodland edge
Fuller & Moreton 1997	UK		Closed canopy, but intermediate age > mature forest	\mathcal{A}
Fuller 2004		Farmland > Woodland		
Hinsley et al. 1995	UK		Structure diversity and open canopy	
Mason & Macdonald 2000	UK	Residential areas > Farmland		
Calladine et al. 1997	UK	Woodland > Farmland		
Dunn & Morris 2012	UK		81.	Scrub and hedgerows 4 m tall, bare ground and fallow > grazed lands
Dunn et al. 2021	UK			Fallows, semi-natural grassland, amenity lands
Tree 2018; de Klee 2019	UK			Patches of natural woodland and scrub
Biljsma 1985	NL	Woodland > Farmland		
Gaitzenauer 1990	AT	X V	Dense > Open	Patches of natural woodland and scrub
Gruychev 2020	BG	Riparian > Woodland > Farmland		
Kleemann & Quillfeldt 2014	DE	Woodland > Farmland	Grasslands and clearings. Dense deciduous and middle-aged mixed forests	
Fernandez & Camacho 1989	ES	Farmland > Woodland and shrub		Tree crops, shrub
Rocha & Hidalgo 2002	ES	Wooded pastureland > Farmland	Proximity to cereal crops	No herbicides
Gutierrez 2001	ES	Woodland > Farmland		Olive groves
Camprodon & Brotons 2006	ES		Open (clearing and thinning) > Dense	
Bermudez 2020	ES		Water bodies	Tree crops, water bodies
Saenz de Buruaga et al. 2012	ES	Riparian > Woodland > Farmland	Lower tree cover	Hedgerows
Herrando et al. 2014	ES			Rediced shrub encroachment
Herrando et al. 2016	ES	Woodland > Farmland		
Gutierrez-Galan et al. 2018	ES		Proximity to cereal crops and open areas with weeds	

Carricondo 2016	ES	Farmland > Woodland		
Moreno-Zarate et al. 2020	ES			Tree crops and mixed crops
Aubineau & Boutin 1998	FR			Hedge density
Szep et al. 2012	HU	Woodland > Farmland	Farmland in vicinity	
Bakaloudis et al. 2009	GR		Higher canopy cover. Medium size > mature pine trees	
Chiatante et al. 2020	IT	Riparian, tree plantations and Woodland > Farmland		Hedgerow density
Dias et al. 2013	РТ	Woodland > Riparian > Farmland	Open > Dense. No woody understory	Tree crops
Dias 2016	РТ	Woodland > Farmland	Conifer> Broadleaved	Orchards, shrubs

739 **Table 2**. Summary of main findings of studies assessing the habitat structure of areas where turtle doves occur, ranked up, where possible, following the

order of preference shown by the species (i.e. habitat 1 was where the highest abundance or preference was recorded). 'Landscape' is the dominant cover of

surrounding land, as shown by CORINE land cover map available for the year nearest to study period (FA = farmland; ML = mixed landscape; FO = forest).

742 'Canopy' cover follows the FAO Land Cover Classification System http://www.fao.org/3/x0596e/X0596e01n.htm (C = closed (more than 60-70 percent); O =

open (60-70 percent to 10-20 percent); S = sparse (10-20 percent to 1 percent); L = linear woody structure (riparian forest, windbreak, hedgerow, bocage).

744 'Understorey' describes the structure of the underlying layer of vegetation (H = herbaceous; W = woody; B = bare soil; FF = forest floor (leaves, detritus, etc.)).

- 745 'Herbivory' describes whether grazing/browsing occurs, and which animals are involved (• = wild animals; = livestock). For each category, a grey cell
- indicates inferred information (e.g., from pictures of the area, etc.) rather than provided in the publication.

HABITAT 1	Landscape	canopy	understorey	herbivory	HABITAT 2	Landscape	canopy	understorey	herbivory	HABITAT 3	Landscape	canopy	understorey	herbivory	HABITAT 4	Landscape	cnopy	understorey	herbivory	COUNTRY	REFERENCE
SEMI-NATURAL LAI	MI-NATURAL LANDSCAPES (where non-farmland component of the landscape predominant, or the unmanaged area within the farmland landscape is la																				
Mediterranean mixed forest	FO	0	Н	•							X									ES	Camprodon & Brotons 2006
Conifer	ML	0	Н	٠	Mixed forest	ML	0	Н	•											GR	Bakaloudis et al. 2009
Broadleaved	ML	0	Н	0•						$\left(\right) $										UK	Tree 2018, Klee 2019
Woody linear (riparian)	ML	L	n/a		Broadleaved	ML	0	Н	•	Conifer	ML	n/a	Н	•	Shrubland	ML	n/a	n/a	•	BG	Gruychev 2020
Mediterranean mixed forest	ML	0	Н	•	Mediterranean mixed forest	FO	0	н	•	0										ES	Gutiérrez-Galán et al. 2018
SEMI-TRANSFORM	ed lani	DSCAF	ES (ar	eas w	here farmland is mi	xed wi	ith un	mana	ged f	forested areas at t	the la	ndscap	oe leve	el)							
Agroforestry (dehesa)	ML	0	Н	0	Permanent crops (olive)	ML	0	Н		Mediterranea n mixed forest	ML	n/a	n/a	•	Woody linear (riparian)	ML	S	n/a		ES	Rocha & Hidalgo 2002
Semi-arid mixed shrub-pine woodland	ML	0	В	٠	Permanent crops (almond, citrus)	ML	0	Н		Conifer forest	FO	0	n/a	•						ES	Bermúdez 2020
Woody linear (riparian)	ML	L	n/a		Evergreen oak forest w crops	ML	0	Н		Shrubland	ML	0	W		Farmland / pasture	ML	S	Н	0	ES	Sáenz de Buruaga et al. 2012
Broadleaved	ML	n/a	n/a		Miscellaneous	ML	n/a	n/a		Pasture	ML	n/a	n/a	0	Arable land	ML	0	Н		UK	Browne 2002, Browne & Aebischer 2003, Browne et al. 2004

Broadleaved (schlerophyll)	ML	0	Н	•	Conifer	ML	С	Н	•	Permanent M crops	LO	Н		Woody linear (riparian, hedgerows)	ML	L	n/a		PT	Dias et al. 2013, Dias 2016
HIGHLY TRANSFORM isolated)	ied la	NDSC	APES (where	e farmland compon	ent of	the la	andsca	ipe is	clearly predominant	;, and w	oodeo	l/unm	hanaged elements	s are si	mall	or			
Mixed forests	ML	С	n/a	0•	Conifer	ML	С	n/a	0•	Residential area M	0	Н		Built-up area	ML	0	Н		NL	Bijlsma 1985
Shrubland	FA	С	W	0	Broadleaved	FA	С	W	0	Broadleaved FA	0	W	0	Woody linear (windbreaks, riparian)	FA	С	W	0	AT	Gaitzenauer 1990
Broadleaved	ML	С	FF	٠															UK	Fuller & Moreton 1987
Residential area	FA	0	Н		Woody linear (hedgerow)	FA	L	W		Broadleaved FA	n/a	n/a		Shrubland	FA	С	W		UK	Mason & Macdonald 2000
Miscellaneous	FA	n/a	n/a		Pasture	FA	0	Η	0	Broadleaved FA	n/a	n/a		Arable land	FA	0	Н		UK	Browne 2002, Browne & Aebischer 2003, Browne et al. 2004
Woodland	FA	0	W																UK	Hinsley et al. 1995
Mixed forest	FA	Т	W	•	Broadleaved	FA	С	Н	•	Pasture F4	0	W	0	Shrubland	FA	С	W		DE	Kleemann & Quillfeldt 2014
Agroforestry ("bocage")	FA	L	Н	0						10.									FR	Lormée 2015
Conifer (plantation)	ML	С	FF		Woody linear (hedgerow)	ML	С	W		5									UK	Baines 2019
Broadleaved (poplar plantations)	FA	С	н		Riparian forests	FA	L	n/a		Shrubland FA	C C	W		Woody linear (hedgerow)	FA	L	W		IT	Chiatante et al. 2020

747 N.B: The study by Browne (2002), Browne & Aebischer (2003) and Browne et al. (2004) appears twice because it compared habitat use in two study areas

748 within different landscapes.

Country / region	Study year	Nests	Substrates used	Study type	Reference
UK	1962-1966	511	43% Crataegus monogyna, 17% Sambucus nigra, 6% Prunus spinosa, 6% wild rose or bramble, 5% Salix, 12% other deciduous trees, 5% conifers, 3% orchards or ornamental trees, 1% Ilex aquifolium, 1% Hedera helix and lonicera periclymenum, 1% Ulex europaeus.	peer-reviewed paper	Murton 1968
East Anglia (UK)	1996	31	65% Crataegus monogyna, 16% Sambucus nigra, 6% Prunus spinosa, 3% Acer pseudoplatanus, Picea albies, Malus silvestris, Ulmus glabra	report	Calladine et al. 1997
East Anglia (UK)	1998-2000	143	64% thorny bushes, 13% coniferous trees, 10% Elder, 6% broadleaved trees, 6% fruit trees	peer-reviewed paper	Browne & Aebischer 2004
Poitou (FR)	1990´s	59	35% Crataegus monogyna, 30% Coryllus avellana, 10% Prunus spinosa, 5% Acer campestre, 5% Euonymus europaeus, 5% Pyrus communis, 5% Salix caprea, 5% Sambucus nigra	conference proceedings	Aubineau & Boutin 1998
France	2000´s		108 species used, but <i>Crataegus monogyna, Prunus spinosa</i> and <i>Sambucus nigra</i> particularly favoured	popular science	Lormée 2015
Bulgaria	2014-2016	37	24% Pinus nigra, 16% Quercus cerris, 16% Quercus pubescens, 8% Ulmus minor, 8% Acer negundo, 3% Paliurus spina-christi, 8% Salix sp.; 6% Pyrus, 5% Robinia pseudocacacia		Gruychev 2017
Pontevedra (ES)	1989	5	40% Rubus ulmifoluis, 20% Betula celtiberica, 20% Crataegus monogyna, 20% Salix	report	Fernandez & Camacho 1989
Palencia (ES)	1989	11	54% Rosa canina, 18% Rubus ulmifolius, 9% Crataegus monogyna, 9% Salix, 9% Ulmus	report	Fernandez & Camacho 1989
Barcelona(ES)	1989	3	33.3% Juniperus oxycedrus,33.3% Quercus faginea, 33.3% Rubus ulmifolius	report	Fernandez & Camacho 1989
Madrid (ES)	1989	21	33% Rubus ulmifolius, 19% Crataegus monogyna, 19% Salix, 15% Ulmus minor, 9% Quercus rotundifolia, 5% Populus nigra	report	Fernandez & Camacho 1989
Ciudad Real (ES)	1989	51	82% Olea europaea, 14% Pinus halepensis, 4% Ceratonia siliqua	report	Fernandez & Camacho 1989
Caceres (ES)	1989	48	100% Quercus rotundifolia	report	Fernandez & Camacho 1989
Cordoba (ES)	1989	68	98% Olea europaea, 2% Quercus rotundifolia	report	Fernandez & Camacho 1989
Murcia (ES)	1989	52	87% Olea europaea, 11% Pinus halepensis, 2% Ceratonia siliqua	report	Fernandez & Camacho 1989
Extremadura (ES)			76% Quercus ilex rotundifolia; 7% Olea europaea, 6% Pinus sp., 3% Quercus suber, 2% Eucaliptus sp., <2% Fraxinus excelsior, Ficus carica, Quercus faginea, Populus nigra, Alnus glutinosa, Salix, Quercus pyrenaica, Populus alba, Arbutus unedo	book	Rocha & Hidalgo 2002

Table 3. Summary of studies providing quantitative information on the use of nest substrates by Turtle Doves in Europe.

Spain	2012-2013		25% Pinus sp., 18% Olea europaea, 18% Quercus ilex, 14% Quercus pyrenaica, 12% Fraxinus angustifolia, <5% Prunus dulcis, Quercus coccifera, Juniperus sp., Quercus faginea, Quercus coccifera	report	Sáenz de Buruaga et al. 2013
Castilla la Mancha and Cataluña (ES)	2018-2019	64	56% Quercus sp., 36% Pinus sp., 4% Olea europaea and Prunus dulcis, 1% Arbutus unedo, 1% Juniperus oxycedrus	conference poster	Arroyo et al. 2019
Algarve (PT)	2003-2004	84	41% Quercus sp., 19% Olea europaea and Prunus dulcis, 12% coniferous trees, 4% broad-leaved trees, 6% thorny bushes, 18% other bushes	conference poster	Dias & Rego 2017

Table 4. Plant species whose seeds have been reported as ingested by Turtle Dove.

Taxonomic unit	Family	Grown	Annual	Bien- nial	Peren- nial	References
Abies alba	Pinaceaea	Wild			•	Bijlsma (1985)
Acer campestre	Sapindaceaea	Wild			•	Dunn et al. (2018)
Achillea millefolium	Asteraceae	Wild			•	Dunn et al. (2018)
Agropyron sp.	Poaceae	Wild			•	Murton et al. (1964)
Agrostis sp.	Poaceae	Wild	•		•	Dunn et al. (2018)
Agrostis stolonifera	Poaceae	Wild			•	Dunn et al. (2018)
Alopecurus myosuroides	Poaceae	Wild	•			Dunn et al. (2018)
Alopecurus sp.	Poaceae	Wild	•		•	Dunn et al. (2018)
Amaranthus blitoides	Amaranthaceae	Wild	•			Kiss et al. (1978)
Amaranthus deflexus	Amaranthaceae	Wild	•	•	•	Gutiérrez-Galán & Alonso (2016)
Amaranthus retroflexus	Amaranthaceae	Wild	•			Kiss et al. (1978)
Amaranthus sp.	Amaranthaceae	Wild	•	$\mathbf{\hat{c}}$	X	Jiménez et al. (1992), Dias & Fontoura (1996), Dunn et al. (2018)
Anagallis arvensis	Primulaceae	Wild		•		Murton et al. (1964), Dunn et al. (2018)
Anagallis sp.	Primulaceae	Wild	•	•	•	Dunn et al. (2018)
Anthemis cotula	Asteraceae	Wild				Murton et al. (1964), Dunn et al. (2018)
Anthriscus sp.	Apiaceae	Wild		•	•	Dunn et al. (2018)
Apiaceae	Apiaceae	Wild	•		•	Dunn et al. (2018)
Arrhenatherum elatius	Poaceae	Wild			•	Dunn et al. (2018)
Artemisia vulgaris	Asteraceae	Wild			•	Dunn et al. (2018)
Asperula sp.	Rubiaceae	Wild	•		•	Gutiérrez-Galán & Alonso (2016)
Asteraceae	Asteraceae	Wild	•	•	•	Dunn et al. (2018)
Atriplex sp.	Amaranthaceae	Wild	•		•	Dunn et al. (2018)
Atriplex patula	Amaranthaceae	Wild	•			Murton et al. (1964), Browne & Aebischer (2003)
Avena fatua	Poaceae	Wild	•			Calladine et al. (1997)
Avena sp.	Poaceae	Wild	•			Dunn et al. (2018)
Bellis perennis	Asteraceae	Wild	•		•	Dunn et al. (2018)
Boraginaceae	Boraginaceae	Wild	•	•	•	Dunn et al. (2018)
Borago officinalis	Boraginaceae	Wild	•			Dunn et al. (2018)
Brassica carinata	Brassicaceae	Brassica	•			Dunn et al. (2018)
Brassica juncea	Brassicaceae	Brassica	•			Dunn et al. (2018)
Brassica napus	Brassicaceae	Brassica	•	•		Murton et al. (1964), Calladine et al. (1997), Browne & Aebischer (2003), Dunn et al. (2018)
Brassica oleracea	Brassicaceae	Brassica		•	•	Dunn et al. (2018)
Brassica rapa	Brassicaceae	Brassica	•	•		Dunn et al. (2018)

Brassica sp.	Brassicaceae	Brassica	•	•	•	Jiménez et al. (1992), Dias & Fontoura (1996), Dunn et al. (2018)
Brassicaceae	Brassicaceae	Brassica	•	•	•	Bijlsma (1985), Dunn et al. (2018)
Calendula arvensis	Asteraceae	Wild	•	•		Gutiérrez-Galán & Alonso (2016)
Calystegia sepium	Convolvulaceae	Wild			•	Dunn et al. (2018)
Cannabis sativa	Cannabaceae	Fed	•			Dunn et al. (2018)
Capsella bursa-pastoris	Brassicaceae	Brassica	•	•		Dunn et al. (2018)
Carthamus glaucus	Asteraceae	Wild	•			Dunn et al. (2018)
Carthamus sp.	Asteraceae	Wild	•			Dunn et al. (2018)
Carthamus tinctorius	Asteraceae	Fed	•			Dunn et al. (2018)
Caryophyllaceae	Caryophyllaceae	Wild	•		•	Dunn et al. (2018)
Cenchrus americanus	Роасеае	Fed	•			Dunn et al. (2018)
Centaurea sp.	Asteraceae	Wild	•		•	Dunn et al. (2018)
Cerastium fontanum	Caryophyllaceae	Wild		•	•	Dunn et al. (2015)
Cerastium glomeratum	Caryophyllaceae	Wild	•			Dunn et al. (2018)
Cerastium holosteoides	Caryophyllaceae	Wild			•	Murton et al. (1964)
Chamaecyparis lawsoniana	Cupressaceaea	Cultivated			•	Dunn et al. (2018)
Chenopodium album	Amaranthaceae	Wild	•			Murton et al. (1964), Dunn et al. (2018)
Chenopodium polyspermum	Amaranthaceae	Wild				Dunn et al. (2018)
Chenopodium sp.	Amaranthaceae	Wild	•		•	Jiménez et al. (1992), Dias & Fontoura (1996), Dunn et al. (2018)
Chromolaena odorata	Asteraceae	Wild			•	Dunn et al. (2018)
Chrozophora tinctoria	Euphorbiaceae	Wild	•			Jiménez et al. (1992), Gutiérrez- Galán & Alonso (2016)
Cirsium arvense	Asteraceae	Wild			•	Dunn et al. (2018)
Cirsium velatum	Asteraceae	Wild			•	Dunn et al. (2018)
Cirsium vulgare	Asteraceae	Wild		•		Dunn et al. (2018)
Citrus sp.	Rutaceaea	Cultivated			•	Dunn et al. (2018)
Clematis vitalba	Ranunculaceae	Wild			•	Dunn et al. (2018)
Convolvulus arvensis	Convolvulaceae	Wild			•	Gutiérrez-Galán & Alonso (2016)
Convolvulus sp.	Convolvulaceae	Wild	•		•	Jiménez et al. (1992), Dias & Fontoura (1996)
Corydalis (=Ceratocapnos) claviculata	Papaveraceae	Wild	•			Bijlsma (1985)
Crassulaceae	Crassulaceaea	Wild	•	•	•	Dunn et al. (2018)
Cucumis sp.	Cucurbitaceae	Cultivated	•		•	Dunn et al. (2018)
Cucurbitaceae	Cucurbitaceae	Cultivated	•		•	Dunn et al. (2018)
Cynara humilis	Carduoideae	Wild			•	Gutiérrez-Galán & Alonso (2016)
Dactylis glomerata	Роасеае	Wild			•	Dunn et al. (2018)
Dactyloctenium aegyptium	Poaceae	Wild	•			Dunn et al. (2018)
Deschampsia flexuosa	Poaceae	Wild	•			Bijlsma (1985)

						Murton et al. (1964), Gutiérrez-
Echium plantagineum	Boraginaceae	Wild	•	•		Galán & Alonso (2016)
Elymus repens	Poaceae	Wild			•	Dunn et al. (2018)
Epilobium sp.	Onagraceaea	Wild	•		•	Dunn et al. (2018)
Euphorbiaceae	Euphorbiaceae	Wild	•	•	•	Dunn et al. (2018)
Euphorbia sp.	Euphorbiaceae	Wild	•	•	•	Murton et al. (1964)
Festuca sp.	Poaceae	Wild			•	Murton et al. (1964), Dunn et al. (2018)
Fumaria officinalis	Papaveraceae	Wild	•			Browne & Aebischer (2003), Dunn et al. (2015)
Fumaria sp.	Papaveraceae	Wild	•			Murton et al. (1964), Dias & Fontoura (1996)
Galium aparine	Rubiaceaea	Wild	•			Murton et al. (1964), Dunn et al. (2018)
Geraniaceae	Geraniaceae	Wild	•		•	Dunn et al. (2018)
Geranium dissectum	Geraniaceae	Wild	•			Dunn et al. (2018)
Geranium lucidum	Geraniaceae	Wild		·		Dunn et al. (2018)
Geranium molle	Geraniaceae	Wild	•	$\boldsymbol{\Sigma}$		Gutiérrez-Galán & Alonso (2016), Dunn et al. (2018)
Geranium pusillum	Geraniaceae	Wild				Dunn et al. (2018)
Geum urbanum	Rosaceae	Wild			•	Dunn et al. (2018)
Guizotia abyssinica	Asteraceae	Fed	·			Dunn et al. (2018)
Helianthemum sp.	Cistaceae	Wild	•		•	Jiménez et al. (1992)
Helianthus annuus	Asteraceae	Fed	•			Kiss et al. (1978), Jiménez et al. (1992), Dias & Fontoura (1996), Gutiérrez-Galán & Alonso (2016), Dunn et al. (2018)
Helianthus argophyllus	Asteraceae	Fed	•			Dunn et al. (2018)
Helminthotheca echioides	Asteraceae	Wild	•		•	Dunn et al. (2018)
Holcus lanatus	Poaceae	Wild			•	Dunn et al. (2018)
Holcus sp.	Poaceae	Wild	•		•	Dunn et al. (2018)
Hordeum sp.	Poaceae	Cultivated	•		•	Dunn et al. (2018)
Hordeum vulgare	Poaceae	Cultivated	•			Jiménez et al. (1992), Dias & Fontoura (1996), Gutiérrez-Galán & Alonso (2016), Dunn et al. (2018)
Hypecoum sp.	Papaveraceae	Wild	•			Dias & Fontoura (1996)
Jacobaea vulgaris	Asteraceae	Wild		•		Dunn et al. (2018)
Kickxia spuria	Plantaginaceae	Wild	•			Murton et al. (1964)
Larix decidua	Pinaceaea	Wild			•	Bijlsma (1985)
Lathyrus sp.	Fabaceae	Wild	•		•	Dias & Fontoura (1996)
Linum usitatissimum	Linaceaea	Cultivated	•			Calladine et al. (1997)
Linum sp.	Linaceaea	Cultivated	•	•	•	Dunn et al. (2018)
Lolium sp.	Poaceae	Wild	•	İ	•	Dunn et al. (2018)
Malva sp.	Malvaceae	Wild	•		•	Gutiérrez-Galán & Alonso (2016)
Medicago lupulina	Fabaceae	Wild	•		•	Dunn et al. (2015)

Medicago sp.	Fabaceae	Wild	•		•	Murton et al. (1964), Dias & Fontoura (1996)	
Melilotus sp.	Fabaceae	Wild	•	•		Dias & Fontoura (1996)	
Ornithopus compressus	Fabaceae	Wild	•			Gutiérrez-Galán & Alonso (2016)	
Panicum miliaceum	Роасеае	Fed	•			Dunn et al. (2018)	
Papaver rhoeas	Papaveraceae	Wild	•			Dunn et al. (2018)	
Papaver sp.	Papaveraceae	Wild	•	•	•	Dias & Fontoura (1996)	
Pastinaca sativa	Apiaceae	Cultivated		•	•	Dunn et al. (2018)	
Pennisetum glaucum	Роасеае	Cultivated	•			Kiss et al. (1978)	
Persicaria lapathifolia	Polygonaceaea	Wild	•			Dunn et al. (2018)	
Persicaria maculosa	Polygonaceae	Wild	•			Browne & Aebischer (2003)	
Phalaris sp.	Poaceae	Wild	•		•	Dunn et al. (2018)	
Picea abies	Pinaceaea	Wild			•	Bijlsma (1985)	
Pinus sp.	Pinaceaea	Wild			•	Dunn et al. (2018)	
Pinus sylvestris	Pinaceaea	Wild			•	Bijlsma (1985)	
Pisum sativum	Fabaceae	Cultivated	•		X	Dunn et al. (2018)	
Plantago lanceolata	Plantaginaceae	Wild			•	Dunn et al. (2018)	
Poa annua	Poaceae	Wild				Dunn et al. (2018)	
Poa infirma	Poaceae	Wild	•			Dunn et al. (2018)	
Poa sp.	Poaceae	Wild	•		•	Dunn et al. (2018)	
Poa trivialis	Poaceae	Wild			•	Dunn et al. (2018)	
Poaceae	Poaceae	Wild	•		•	Dunn et al. (2018)	
Polygonum aviculare	Polygonaceae	Wild	•			Browne & Aebischer (2003)	
Polygonum lapathifolium	Polygonaceae	Wild	•			Gutiérrez-Galán & Alonso (2016)	
Polygonum sp.	Polygonaceae	Wild	•		•	Murton et al. (1964), Kiss et al. (1978)	
Potentilla sp.	Rosaceae	Wild	•	•	•	Dunn et al. (2018)	
Primulaceae	Primulaceae	Wild	•		•	Dunn et al. (2018)	
Prunus sp.	Rosaceae	Wild			•	Dunn et al. (2018)	
Ranunculus repens	Ranunculaceae	Wild			•	Murton et al. (1964), Calladine et al. (1997)	
Ranunculus sp.	Ranunculaceae	Wild	•		•	Gutiérrez-Galán & Alonso (2016)	
Raphanus raphanistrum	Brassicaceae	Wild	•			Gutiérrez-Galán & Alonso (2016)	
Raphanus sativus	Brassicaceae	Cultivated	•	•		Dunn et al. (2018)	
Reseda lutea	Resedaceae	Wild	•	•	•	Murton et al. (1964), Browne & Aebischer (2003)	
Retama sphaerocarpa	Fabaceae	Wild			•	Jiménez et al. (1992)	
Rorippa sylvestris	Brassicaceae	Brassica			•	Dunn et al. (2018)	
Rosa sp.	Rosaceae	Wild			•	Dunn et al. (2018)	
Rosaceae	Rosaceae	Wild	•		•	Dunn et al. (2018)	
Rubus sp.	Rosaceae	Wild			•	Dunn et al. (2018)	
Rumex acetosella	Polygonaceae	Wild		1	•	Bijlsma (1985)	
Rumex crispus	Polygonaceae	Wild			•	Dias & Fontoura (1996)	

Rumex sp.	Polygonaceae	Wild	•		•	Murton et al. (1964), Dias & Fontoura (1996), Gutiérrez-Galán & Alonso (2016)	
Salicornia sp.	Amaranthaceae	Wild	•			Dunn et al. (2018)	
Salsola kali	Amaranthaceae	Wild	•			Gutiérrez-Galán & Alonso (2016)	
Sambucus nigra	Adoxaceaea	Wild			•	Dunn et al. (2018)	
Senecio vulgaris	Asteraceae	Wild	•			Dunn et al. (2018)	
Setaria viridis	Poaceae	Wild	•			Kiss et al. (1978)	
Silene alba	Caryophyllaceae	Wild	•	•	•	Murton et al. (1964)	
Silene vulgaris	Caryophyllaceae	Wild			•	Murton et al. (1964)	
Silene sp.	Caryophyllaceae	Wild	•	•	•	Gutiérrez-Galán & Alonso (2016)	
Sinapis sp.	Brassicaceae	Brassica	•			Murton et al. (1964)	
Sonchus arvensis	Asteraceae	Wild			•	Dunn et al. (2018)	
Sorghum sp.	Poaceae	Fed	•		•	Dunn et al. (2018)	
Spergula arvensis	Caryophyllaceae	Wild	•			Murton et al. (1964)	
Spergula vernalis	Caryophyllaceae	Wild	•			Bijlsma (1985)	
Stellaria media	Caryophyllaceae	Wild			•	Murton et al (1964), Bijlsma (1985), Calladine et al. (1997), Browne & Aebsicher (2003), Gutiérrez-Galán & Alonso (2016), Dunn et al. (2018)	
Stellaria neglecta	Caryophyllaceae	Wild	·	•		Dunn et al. (2018)	
Stellaria pallida	Caryophyllaceae	Wild	•	•		Dunn et al. (2018)	
Stellaria sp.	Caryophyllaceae	Wild	•	•	•	Murton et al. (1964)	
Suaeda maritima	Amaranthaceae	Wild			•	Dunn et al. (2018)	
Suaeda sp.	Amaranthaceae	Wild	•		•	Dunn et al. (2018)	
Silybum marianum	Asteraceae	Wild	•	•		Gutiérrez-Galán & Alonso (2016)	
Symphytum sp.	Boraginaceae	Wild			•	Dunn et al. (2018)	
Thlaspi arvense	Brassicaceae	Brassica	•			Dunn et al. (2018)	
Trifolium pratense	Fabaceae	Wild	•		•	Dunn et al. (2015)	
Trifolium repens	Fabaceae	Wild			•	Dunn et al. (2015)	
Trifolium sp.	Fabaceae	Wild	•		•	Murton et al. (1964)	
Trifolium stellatum	Fabaceae	Wild	•			Gutiérrez-Galán & Alonso (2016)	
Tripleurospermum maritimum	Asteraceae	Wild	•			Dunn et al. (2018)	
Triticeae	Poaceae	Cultivated	•			Dunn et al. (2018)	
Triticum aestivum	Poaceae	Cultivated	•			Murton et al. (1964), Kiss et al. (1978), Jiménez et al. (1992), Calladine et al. (1997), Browne & Aebischer (2003), Dunn et al. (2018)	
Triticum sp.	Poaceae	Cultivated	•			Dias & Fontoura (1996), Gutiérrez-Galán & Alonso (2016), Dunn et al. (2018)	
Tussilago farfara	Asteraceae	Wild			•	Dunn et al. (2018)	

Urtica dioica	Urticaceae	Wild			•	Browne & Aebischer (2003), Dunn et al. (2018)
Urtica urens	Urticaceae	Wild	٠			Calladine et al. (1997)
Valerianella sp.	Caprifoliaceae	Wild	•	•		Dias & Fontoura (1996)
Vicia hirsuta	Fabaceae	Cultivated	٠			Dunn et al. (2018)
Vicia sp.	Fabaceae	Wild	•		•	Kiss et al. (1978), Dias & Fontoura (1996), Gutiérrez-Galán & Alonso (2016)
Vicia sativa	Fabaceae	Cultivated	•			Murton et al (1964), Jiménez et al. (1992), Browne & Aebsicher (2003), Dunn et al. (2015), Gutiérrez-Galán & Alonso (2016), Dunn et al. (2018)
Viola arvensis	Violaceae	Wild	•	•		Browne & Aebischer (2003), Dunn et al. (2018)
Viola tricolor	Violaceae	Wild	٠	•	•	Murton et al. (1964)
Violaceae	Violaceae	Wild	٠		•	Dunn et al. (2018)
Zea mays	Poaceae	Fed	٠		X	Gutiérrez-Galán & Alonso (2016)
Ziziphus spina-christi	Rhamnaceaea	Wild			•	Dunn et al. (2018)

755 SUPPLEMENTARY MATERIAL

756 Table SI. Relative importance of the 40 environmental predictors of the eight Species Distribution

757 Models for *Streptopelia turtur* in the second European Breeding Bird Atlas, EBBA2 (Keller *et al.* 2020)

- and their weighted Ensemble Prediction. Variable importance ranges between 0 (no importance) to
- 759 100 %.

Name of variable	Variable	Type of	
(weighted ensemble prediction of 8 SDMs)	importance %	variable	
atitude	32.5	abiotic	
Aean temperature in the breeding period	24	abiotic	
Rainfed cropland	5.9	biotic	
Aean annual temperature	5.5	abiotic	
vapotranspiration in the breeding period	5.1	abiotic	
Ainimum temperature of the coldest month	4.7	abiotic	
Maximum temperature of the warmest month	2.6	abiotic	
ongitude	2.4	abiotic	
Vell developed soils	1.9	biotic	
Mean elevation	1.8	abiotic	
Fotal annual precipitation	1.6	abiotic	
Nood biomass	1.6	biotic	
Total precipitation in the breeding period	1.1	abiotic	
vlean slope	1.1	abiotic	
Broadleaved forests	1.1	biotic	
luman population density	1	abiotic	
Jrban areas	0.8	abiotic	
Rainfed tree crops	0.6	biotic	
Accumulated NDVI in the breeding period	0.5	biotic	
Distance to the coastline	0.5	abiotic	
Grassland	0.5	biotic	
Mosaic natural vegetation	0.5	biotic	
Shannon habitat diversity Index	0.5	biotic	
rrigated crops	0.3	biotic	
Average forest canopy height	0.3	biotic	
Young soils – weakly developed	0.3	abiotic	
Coniferous forests	0.2	biotic	
Bare areas	0.2	biotic	
Vixed broadleaved and coniferous forests	0.2	biotic	
Mosaic cropland – natural vegetation	0.2	biotic	
Well developed and acid soils	0.2	abiotic	
Net soils	0.2	abiotic	
Soils rich in clay	0.2	abiotic	
Shannon soil diversity Index	0.2	biotic	
	0	biotic	
Wetlands	0		
Netlands Permanent ice	0	abiotic	

Sparse vegetation	0	biotic
Continental water bodies	0	abiotic
Saline soils	0	abiotic